Inventory of Open Space in Colorado:

Status and trends of protected lands in 2007

David M. Theobald^{1,2}, Grant Wilcox², and Janis Whisman³

¹Department of Human Dimensions of Natural Resources, Colorado State University

²Natural Resource Ecology Lab, Colorado State University

³Southpaw Consulting, LLC, Longmont, Colorado

Executive Summary

The purpose of this research was to complete an inventory of open space in Colorado and to provide basic information about the status and trends of open space lands in Colorado. The overall goal of this report is to present findings of a statewide inventory of open space in Colorado. The need for this inventory has been expressed frequently over the past decade or so by a variety of groups and commissioned reports. Most recently Governor Owens asked the Great Outdoors Colorado Board (GOCO) to create a database of protected land, to provide better information to best protect open spaces. GOCO responded by approving a contract with CSU and Southpaw Consulting to produce an inventory built on the Colorado Ownership, Management and Protection (COMaP) project.

We developed the inventory through a structured process: first gathering and acquiring existing datasets from federal, state, and local governments and organizations and then, through targeted collection efforts to fill in data gaps. We contacted over 450 agencies and collected over 222 spatial datasets as well as spreadsheets with a variety of attribute information. These spatial datasets are typically available as ESRI shapefiles or geodatabases¹. Other datasets were created at the Natural Resource Ecology Lab by digitizing legal descriptions available from County Clerk & Recorder's offices. We also collected a variety of attributes associated with each protected parcel that help to track data about the agency that owns and/or manages the land, is public access allowed, the type of protection mechanism, etc. We specifically removed any information about the name of the private property owner from the publicly available datasets.

Please note that this inventory was designed to map only formally-conserved and protected lands. Privately-owned land provides additional 'de facto' open space, but such land is not included in the inventory because it has not been legally protected from development through conservation easement or sale to a public entity for open space use.

Summary of Results:

We found that 29,904,734 acres of Colorado have some form of protection by federal, state, local, or private conservation organizations:

¹ See http://www.esri.com/software/arcgis/geodatabase/index.html or http://www.esri.com/library/whitepapers/pdfs/shapefile.pdf for a complete description of ESRI data formats

- Local protection (city/county governments and land trusts) accounts for 1,780,856 acres (~3% of Colorado) (both fee and conservation easement).
- Lands protected by state agencies account for 3,237,575 acres (~5%)
- Federally owned lands account for 24,886,303 acres (~37%).

GOCO has helped fund roughly 460 projects across the state, protecting 551,127 acres:

- Roughly half of the acres involving GOCO projects have been to help conserve private lands
- ~13% (73,184 acres) on land trust owned lands
- Approximately 8% on local (city/county) government owned lands.
- A little more than half the acres have predominately protected agricultural lands, and slightly more than a third have protected natural area/wildlife habitat.
- Since 2000, the number of acres of land protected by conservation easements has more than doubled from the amount of protected lands before 2000.

Products Available:

- COMaP V6 Geodatabase including final, edit, and overlap datasets. Symbology layer files. Technical document and metadata describing the COMaP process and content.
- COMaP website displaying maps, reports and other supplementary COMaP information, www.nrel.colostate.edu/projects/comap
- Maps of general ownership and management in Adobe Acrobat (.pdf) format for download.
- Display of COMaP Geodatabase on the Colorado Division of Wildlife Natural Diversity Information Source interactive mapping website, www.ndis.nrel.colostate.edu
- Downloadable Google Earth format (.kml) files to allow viewing of GOCO projects in Google Earth.

Please see the COMaP website for additional tables, maps, and documents of the Colorado open space inventory: www.nrel.colostate.edu/projects/comap/

Inventory of Open Space in Colorado:

Status and trends of protected lands in 2007

David M. Theobald^{1,2}, Grant Wilcox², and Janis Whisman³

¹Department of Human Dimensions of Natural Resources, Colorado State University

²Natural Resource Ecology Lab, Colorado State University

³Southpaw Consulting, LLC, Longmont, Colorado

Introduction

The overall goal of this report is to present findings of a statewide inventory of open space in Colorado. Interest in this inventory of open space has been building over the past decade or so. At various times in the past, many land trusts, local governments have expressed interest in this

type of project to GOCO staff, but none of the interested groups has the capacity to undertake it. A number of newspaper articles over the years have expressed the need as well.²

Box 1. We use the term "open space" here broadly to refer to lands that are not urbanized (not residential, commercial, or industrial). Often open space is used to connote natural lands, but it is also used to refer to other non-urbanized lands such as agricultural (i.e. cropland or grazing land).

For example, a clear articulation of the need came from the Governor's Commission on Saving Open Spaces, Farms and Ranches report from December 2000: "The Commission believes that better data – such as information on wildlife habitat, agricultural land, and watershed areas – will help local communities make land preservation decisions more efficiently and educate the public." Also, the Colorado Conservation Trust has addressed this in part with two surveys over the past five years that have produced tabular information about the number of acres conserved and future needs, but does not present them in a spatial format and results are incomplete An national inventory of open space is conducted by the Land Trust Alliance, which provides broad guidance on trends but not specific details. These reports provide useful information, but are generated from and reported as county-level summaries. Most recently, Governor Owens asked GOCO to create a database of protected land, to provide better information to best protect open spaces, and GOCO responded by approving a contract with CSU and Southpaw Consulting to produce an inventory of open space lands in Colorado.

The purpose of this report is to complete an inventory of open space in Colorado and to provide basic information about the status and trends of open space lands in Colorado. The inventory has

² For example, Joanne Ditmer. 2006. Keeping track of our open space. *The Denver Post*. 16 January.

³ Colorado's Legacy to Its Children. Governor's Commission on Saving Open Spaces, Farms & Ranches, report, December 2000.

⁴ Colorado Conservation Trust. 2005. Colorado Conservation at a Crossroads.

⁵ Land Trust Alliance. 2005 National Land Trust Census. http://www.lta.org/census/

been built on the Colorado Ownership, Management and Protection (COMaP) project. ⁶ The COMaP project has been ongoing at CSU since 1999 after GOCO provided some initial funding to conduct a pilot project in Larimer County. This effort has continued along with funding from The Nature Conservancy, Colorado Division of Wildlife, and USGS Gap Analysis Project. The goal of the COMaP project is to provide comprehensive, consistent, and current information on the ownership, management, and protection of federal, state, and local lands in Colorado. The premise of this effort is that better understanding of the mixture of ownership and management of both public and private lands is needed to ensure a lasting legacy of Colorado's landscapes. Here we report on the inventory of protected lands that we call COMaP version 6.

There are four aspects of the inventory that are important to describe upfront.

First, this inventory is spatially-explicit and is not simply a summary of the number of protected acres per county (though CSU can do this) – instead it is a detailed map (roughly at the scale of a USGS 7.5' topographic quad map, 1:24000 scale) with a comprehensive set of attributes associated with each parcel.

Second, although protection is often used in conservation community to roughly equate with conservation, we use the term protection in a more specific sense. Protection connotes a legal

mechanism to conserve private lands through conservation easements and/or covenants that restrict certain land rights (such as residential development). As a result, if a parcel of land is classified in our inventory as "private with no protection", it means that we do not have specific information about any legal

Box 2. Definition of protected vs. conserved: "unprotected" private land does not necessarily have no conservation value, in fact most lands do, but simply that we have no information about any legal protection mechanism.

protection mechanism – it does not mean that the parcel is either poorly managed or holds no conservation values.

Third, classifying private lands with protection should also not be interpreted as implying public access -- except where expressly stated that public access is provided.⁷

And fourth, the inventory has been built over a few years with the cooperation of a variety of primary data providers and partners – the federal, state, and local governmental and non-profit agencies and trusts.

Box 3. A common misunderstanding about open space is the perception that the public has the right to access lands identified on a map as "protected". Protection can occur as a result of purchasing (fee simple) lands or through restricting development on private lands with a conservation easement. The inventory explicitly records whether public access is allowed or not to all lands.

Approach

We focused our approach to constructing the inventory around three main tasks: (a) collect and compile the spatial data on the location and boundaries of all protected lands; (b) identify the types of attributes associated with each protected land that we wanted to incorporate into the

⁶ On June 19th, 2005. GOCO responded with press release: Lottery-funded Great Outdoors Colorado will undertake open space mapping project – Great Outdoors Colorado Board, June 27, 2005.

⁷ Although some conservation easements expressly provide public access through a trail easement, most do not allow any public access onto the private properties covered by conservation easements.

inventory database, and (c) develop a practical and coordinated means of distributing the inventory.

Collect and compile data

We developed the inventory through a structured process, first gathering and acquiring existing datasets from federal, state, and local governments and organizations and then through targeted collection efforts to fill in data gaps. We have contacted over 450 agencies and collected over 222 spatial datasets as well as spreadsheets with a variety of attribute information. These spatial datasets are typically available as ESRI shapefiles or geodatabases⁸. Other datasets were created at the Natural Resource Ecology Lab by digitizing legal descriptions available from County Clerk & Recorder's offices.. We greatly appreciate the cooperation and sharing of data from these organizations.

We provide a listing in <u>Appendix 1</u> of our estimated confidence in the completeness of the data per county for easements, local open space and parks, and other protected lands. A map showing our confidence level for completeness of easement data is provided as Figure 1.

Table 1: Data sources used and numbers of datasets

Data Source	Number of Agencies	Number of Datasets
Federal Agencies	5	59
State Agencies	3	9
Counties	25	36
Cities/Towns	26	42
Land Trusts	29	37
Other	4	4
Digitized	1	39

⁸ See http://www.esri.com/software/arcgis/geodatabase/index.html or http://www.esri.com/library/whitepapers/pdfs/shapefile.pdf for a complete description of ESRI data formats

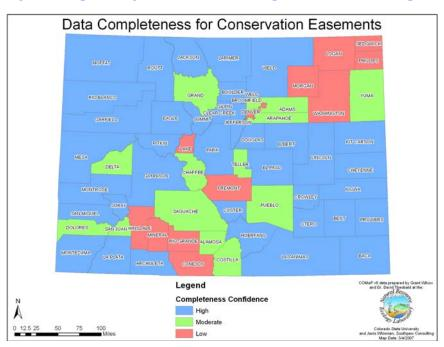


Figure 1: Map showing confidence in data completeness for easements per county.9

We targeted data collection in an effort to fill in data gaps. These gaps were mostly around conservation easements on private lands, although gathering parcel data from county governments provided additional information that was useful for mapping the protected lands. Other gaps occurred because some land trust organizations did not have electronic maps of their easement locations or did not participate in the inventory by sharing data. Note that we remove any information about the property owner name from our datasets. We collected deed, easement, and map documents from the Clerk & Recorder's office from all 17 of the 'first priority' counties that were identified in June 2006 as having good potential for additional data. These were: Archuleta, Baca, Bent, Crowley, Custer, Douglas, El Paso, Huerfano, Kiowa, Kit Carson, Las Animas, Lincoln, Mesa, Park, Prowers, Routt and Weld. Additionally, we collected easement documents from Moffat, Jefferson, Clear Creek, Gilpin, Summit, Ouray, Rio Blanco, Garfield, Montezuma, Cheyenne, Otero, and Larimer Counties.

Scope and design attributes of inventory

We collected a variety of attributes associated with each protected parcel that can be used to track data about the agency that owns and/or manages the land, is public access allowed, the type of protection mechanism, etc. Note that we remove any information about the name of the private property owner from our datasets; however, we retain in the database the fact that the property is private and make every effort to ensure that users of the data recognize those lands as

⁹ Generally, we have high confidence when we have visited the county and collected and reviewed easement documents, moderate confidence when we have received data from the county on conservation easements, and low confidence if we have not visited the county clerk's office nor received any data from the county covering conservation easements.

private and not available for public use, except in rare circumstances where public access is expressly noted. The main attributes are described in <u>Appendix 2</u>.

A key attribute field in our inventory database is the open space categories, which have been developed by GOCO to help track their projects (see Box 4). The definitions assigned to each category here were developed initially from GOCO's definitions that existed in 2005, with some generalizing that eased the task of having to artificially assign a category to every non-GOCO project to enable comparison of GOCO-funded projects to non-GOCO funded projects. Some specificity was applied to some of the definitions to enable NREL to use ArcGIS capabilities to apply one of the open space types to projects not funded by GOCO. For example, since none of the non-GOCO projects were identified as community separators, NREL had to artificially identify which properties were suitable for the 'community separator' category. GOCO's definition of 'community separator' is not easy to apply without specific knowledge of each property and how it visually or physically buffers one city from another, so we artificially arrived at the definition listed below. We also made an additional distinction between GOCO's 'urban open space' type and what were identified for us as 'local park' properties, so that we did not lose that distinction in the data.

Once we had working definitions of GOCO's open space types that could be applied to the data in COMaP, we sought input on the following definitions from a working group of stakeholders that had expressed particular interest in seeing various details of the inventory's attributes. This was done in the spring of 2006, and we also presented these definitions to the GOCO Board in June 2006. We received no comments from either the working group or GOCO indicating that these definitions needed to be modified; however, since GOCO has recently updated its definitions of open space types, this issue could be revisited in a future analysis if desired. GOCO might find this useful, since it has changed how it handles 'urban open space' over time.

Box 4. Open space categories. Although many individual conservation agencies have their own definitions, here we use categories that GOCO has found to be useful in tracking their projects.

Agricultural lands	Farm or ranchland, regardless of total property size or length of time the current owner has operated on the property. Includes cropland (irrigated/dry and fallow/active), headquarters, and grazing land owned in fee.
Buffers/inholdings	Land lying adjacent to local, state or federal land that is primarily open space, but the land could also buffer parks with active recreation.
Community Separators	Locally-defined definitions, but where necessary to interpret, defined as extending 3 miles beyond the municipal boundaries where one municipality is next to another and both have >1,000 people each, or >10,000 people if a municipality is not next to another municipality having >1,000 people.
Greenways/Stream corridors	Locally-defined definitions, but where necessary to interpret - a greenway could be any space within a municipal boundary that serves as open space, but which is generally a long strip of land (however wide); a stream corridor could be any space needed for a natural river/stream corridor and/or for trails along a riparian corridor.
Natural areas/wildlife habitats	Land providing any kind of wildlife habitat or general natural resources.
Urban Open Space	Land within a developed setting that remains in or has been restored to a natural state, regardless of size (can be very small).

State Parks	Land purchased for primary use in the State Parks system.
Local Parks	Land purchased for use as a local (City, County, Metro District, School District, Special District) park.

Dissemination and sharing policy

In addition to this report that summarizes findings of the open space inventory, the inventory database itself is a key product of our work. We have shared this detailed spatial database through three primary means. First, it is available over the internet through a web-browser on the Colorado Division of Wildlife's Natural Diversity Information Source (www.ndis.nrel.colostate.edu). This should allow ready access to the broad public and also provides a variety of contextual datasets such as roads, topographic maps (USGS 7.5' quads), rivers, towns, etc. to provide reference information.

A second way to access the data is through downloading a series of maps for statewide and regions that show all publicly-owned private lands on electronic maps in Adobe PDF format. These are available from the COMaP website: http://www.nrel.colostate.edu/projects/comap/

A third way to access the inventory is by requesting the spatial dataset (as a ArcGIS Geodatabase format) directly from CSU. ¹⁰ Users of this database are sent the database after agreeing to a data disclaimer that states, essentially:

- 1. COMaP datasets are not re-distributable. Distribution of COMaP is maintained through the Natural Resource Ecology Lab at Colorado State University.
- 2. The public and private designation on the datasets does not infer distribution rights.
- 3. Any maps or derived products need to designate the various levels of public access. This can be done with map symbology and/or with a printed statement on the map product stating that public access cannot be inferred from the product.

Note that this provides a mechanism for us to quickly update and communicate with users of the COMaP database. 11

It should also be noted that we maintain two separate versions of the COMaP database (public & private). The private database includes all protected parcels that have been mapped and is only available to COMaP data contributors or collaborators. The public database, which is available to anyone who requests it, is different in that privately-owned, protected lands are removed and simply represented as private land unless this land is managed by a state agency (e.g. State Wildlife Area or State Park). This is done at the request of land trusts that would like to preserve the privacy of landowners who have participated in the conservation process. In accordance with this policy, all maps presented in this document have been prepared using the public database and, therefore, do not show protected private lands.

Since the release of the COMaP Version 5 database in August of 2006, 103 copies have been distributed to various users (62 private and 41 public).

¹⁰ Via sending an email request to: comap@nrel.colostate.edu with requester's name, company (or planned usage), and e-mail address. Note that this is a very large dataset (~100MB) and requires special GIS software and understanding of GIS to manipulate the database.

¹¹ As well as providing some means of accountability.

Statewide analyses of open space

We found that 29,904,734 acres (44.9%) of Colorado have some form of protection. Local protection (city/county governments and land trusts) accounts for 1,780,856 acres in both fee ownership and conservation easement (~3% of Colorado). Lands protected by state agencies account for 3,237,575 acres (~5%), and federally owned lands account for 24,886,303 acres (~37%). Roughly half of the acreage involving GOCO projects helped conserve private lands, roughly 13% on land trust owned lands, and about 8% on local (city/county) government owned lands. A breakdown of general land ownership categories for the entire state including GOCO projects is shown in Table 3.

Table 3: General ownership acreage and percentage for the State of Colorado.

General Ownership	Acres	Percentage	GOCO Projects	GOCO Percentage
Federal	24,886,303	37.36%	88,327 ¹²	16.03%
State	3,237,575	4.86%	87,805	15.93%
Local	349,867	0.53%	46,697	8.47%
Land Trust/NGO	146,230	0.22%	73,184	13.28%
Private Protected	1,284,759	1.93%	255,113	46.29%
Private	36,714,730	55.11%	_	
Total ¹³	66,619,463		551,127	

A map of the total acreages per county protected by state and local government agencies, land trusts, and NGO's (includes privately-owned protected) lands is shown as Figure 2 (also note that a large format, detailed version is provided in <u>Appendix 4</u> and as a PDF from the COMaP website).

¹² These 88,327 acres of federal lands were acquired with assistance from GOCO through a loan to acquire the Baca Ranch.

¹³ Acres in each table throughout the paper have been rounded so totals may not appear to add properly. Complete tables are available on the COMaP website.

Acres of Land per County Protected by State or Local Government,
Land Trusts, & NGOS (includes privately owned protected lands)

| County | County

Figure 2: Map showing acreages of land per county protected by state and local governments or land trusts and NGOs (includes privately-owned protected lands)

A map of statewide general ownership is included as Figure 3 (also note that a large format, detailed version is provided in <u>Appendix 5</u> and as a PDF from the COMaP website).

300,000.1 - 400,000.0

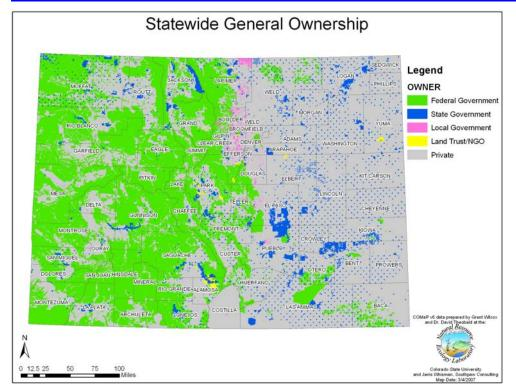


Figure 3: Map showing federal, state, local, and land trust/NGO owned lands in Colorado.

30,000.1 - 40,000.0 40,000.1 - 60,000.0

Of the 460 GOCO projects completed, we have currently mapped 439 and these total 551,127 acres. Unmapped projects include 8 that were closed at the end of 2006 or beginning of 2007, 6 are mapped as larger projects but we have been unable to determine exactly which part of the property GOCO was involved with and 7 have no information available at this time. Unmapped GOCO projects are listed in <u>Appendix 6</u>, along with a description of why each is not mapped. In <u>Appendix 7</u> we provide a table of general land ownership categories per county that includes GOCO projects. A map showing GOCO project acreage per county is given as Figure 4 (also note that a large format, detailed version is provided in <u>Appendix 8</u> and as a PDF from the COMaP website).

GOCO Project acreage per county SEDGWICK LOGAN LARIMER PHILLIPS MOFFAT ROUTT BOULDERWELD YUMA GILPIN CLEAR CREEK DENVER ARAPAHOE GARFIELD. SUMMIT DOUGLAS KIT CARSON FIRERT RARIK MESA LINCOLN DELTA CHEYENNE GUNNISON FREMONT KIOWA CROWLEY SAGUAGHE BENT PROWERS OTERO DOLORES SAN JUAN HINSDALE HUERFANO RIO GRANDE ALAMOS MONTEZUMA LASANIMAS BACA ARCHULETA CONEJOS Legend **GOCO Project Acres** 2000.1 - 4000 0.00 16000.1 - 32000 4000.1 - 8000 32000.1 - 64000 0.01 - 1000 0 12 5 25 50 100 1000.1 - 2000 8000.1 - 16000 64000.1 - 130000 Map Date: 3/4/2007

Figure 4: Map representing GOCO project acres per county

A further breakdown of private protected lands based on the organization that was responsible for the protection is given in Table 4. GOCO project acreage corresponding to the protection is also shown.

Table 4: Area of private protected land by the type of organization responsible for protection.

Protection group	Acres	Percentage	Acres of GOCO Projects	GOCO Percentage
Federal Government	19,817	1.54%	0	0.00%
State Government	220,104	17.13%	9,943	3.90%
Local Government	87,291	6.79%	9,381	3.68%
National Land Trust ¹⁴	244,912	19.06%	51,954	20.37%
State Land Trust ¹⁵	342,993	26.70%	112,484	44.09%
Local Land Trust ¹⁶	326,338	25.40%	42,558	16.68%
Joint Government/Land Trust	43,305	3.37%	28,793	11.29%
Total	1,284,759		255,113	

¹⁴ National land trusts are defined as American Farmland Trust, Inc., Humane Society of the United States Wildlife Land Trust, Rocky Mountain Elk Foundation, The Conservation Fund, The Nature Conservancy, Trust for Public Land, and Wetlands America Trust, Inc. (the non-profit arm of Ducks Unlimited, Inc.)

¹⁵ State land trusts are defined as Colorado Cattlemen's Agricultural Land Trust and Colorado Open Lands.

¹⁶ Local land trusts are defined as all land trusts not listed as either national or state that appear as easement holders in <u>Appendix 9</u>.

Open Space Category Analysis

Using the definitions presented in Box 4, open space categories were assigned to properties of the following owners: State Parks, Colorado Division of Wildlife properties, all local government open space and parks, all land trust/NGO owned properties, and privately owned protected properties excluding golf courses and other recreation sites. These properties resulted in a total of 2,367,304 acres being assigned open space categories. Note that GOCO projects were assigned the open space category given in the GOCO database. Totals for each category including GOCO projects are shown in Table 5. Slightly more than half the area protected through GOCO projects has predominately protected agricultural lands, and slightly more than a third has protected natural area/wildlife habitat.

Table 5: Area of land in each open space category.

Open Space Category ¹⁷	Acres	Percentage	GOCO Project Acreage	GOCO Acres Percentage	Number of GOCO Projects Percentage
Agricultural	402,361	17.00%	309,469	56.15%	44.2%
Buffer/Inholding	461,836	19.51%	8,428	1.53%	8.6%
Community Separator	177,173	7.48%	5,897	1.07%	7.4%
Greenway/Stream Corridor	2,421	0.10%	558	0.10%	4.3%
Local Park	87,031	3.68%	4,106	0.75%	3.6%
Natural Area/Wildlife Habitat	988,237	41.75%	201,792	36.61%	25.1%
State Parks	202,343	8.55%	17,736	3.22%	2.8%
Urban Open Space	45,904	1.94%	3,140	0.57%	4.1%
Total	2,367,304		551,127		

¹⁷ These are the primary categories for each parcel. Some parcels may fit multiple categories but secondary categories have not been assigned at this time.

Conservation Easement Analysis

We identified 1,328,941 acres with external protection mechanisms (agreement, lease, deed restrictions, covenants or easement) and of those properties, 1,293,501 acres were protected through conservation easements. GOCO participated in protecting 372,422 of those acres in conservation easement ¹⁸. A list of easement holders and the acreages held as well as GOCO participation is given as Appendix 9.

We also identified the acreage per county covered by conservation easement and that is displayed graphically in Figure 5 (also note that a large format, detailed version is provided in <u>Appendix 10</u> and as a PDF from the COMaP website).

Conservation Easement Acres per County PHILLIPS RIO BLANCO ARAPAHOE KIT CARSON ELBERT MESA CHEYENNE PROWERS SAN JUAN HINSDAL Legend Conservation Easement Acres per County * 0.1 - 1000 4000.1 - 8000 24000.1 - 40000 1000 1 - 2000 8000.1 - 12000 40000.1 - 64000 2000.1 - 4000 12000.1 - 24000 64000.1 - 156,000 *Includes easements on both public and private land

Figure 5: Map representing conservation easement acres per county.

Page 14 – 3/14/2007

¹⁸ Note that many acres in this analysis are actually protected through a combination of fee simple ownership and conservation easement.

Of the 1,293,501 acres in conservation easement, a total of 1,158,720 acres had known dates of protection and were used in the following analysis of temporal trends in conservation easement acquisitions. Results of the analysis are presented in Figure 6.

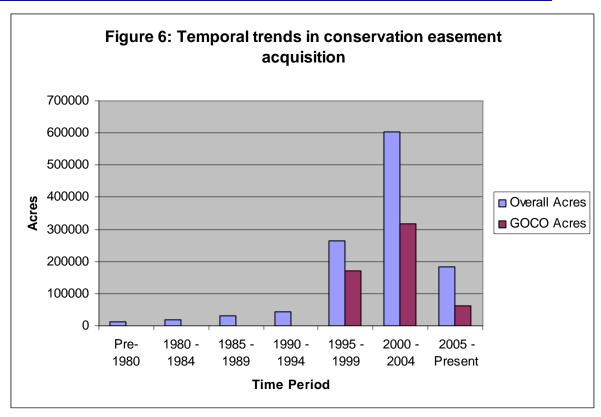


Figure 6: Trends in area of land protected by conservation easements from 1980 through present.

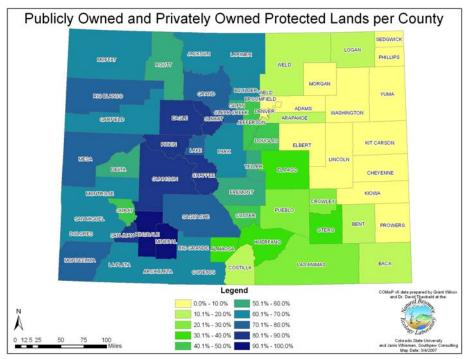
We also examined how different protection processes were used to protect lands in Colorado. These processes include local government processes such as subdivision processes, state initiatives, and federal land protection acts. We found that 76,032 acres had protection processes that were identifiable in the data provided to NREL. These acres are mixed among both private protected and publicly owned lands. We were unable to track specific information about the protection processes for much of the protected land and many protected lands do not involve any of these processes. Acreages and protection processes are shown in Table 6.

Table 6: Acres of protected land that were protected by a known protection process

Protection Process	Acres	Acres with GOCO involvement
Conservation Development	1,926	0
Colorado Wetlands Initiative	481	481
Farm and Ranchlands Protection Program	18,574	16,592
Grassland Reserve Program	7,283	0
Homeowner's Association	938	0
National Wetlands Conservation Act	6,023	5,692
National Migratory Bird Conservation Act	11,202	11,202
Purchase of Development Rights	5,295	3,058
Planned Urban Development	1,553	0
Rural Land Use Plan	9,257	0
Springs Capital Improvements Program	305	0
Special Improvement Maintenance District	83	0
Subdivision	4,964	0
Wetlands Reserve Program	8,140	0
Wetland Mitigation	7	0
Total	76,032	37,025

A final statewide map showing the percentage of land in each county either in public ownership or privately-owned and protected is given as Figure 7 (also note that a large format, detailed version is provided in <u>Appendix 11</u> and as a PDF from the COMaP website).

Figure 7: Map showing percentage of each county in either public ownership or privately-owned and protected.



Regional Analyses

In order to better examine land conservation trends across the state, we distinguished 10 regions of the state based on geographical similarity (Figure 8; also note that a large format, detailed version is provided in <u>Appendix 12</u> and as a PDF from the COMaP website). A complete summary table by region of protected lands is provided in <u>Appendix 13</u>.

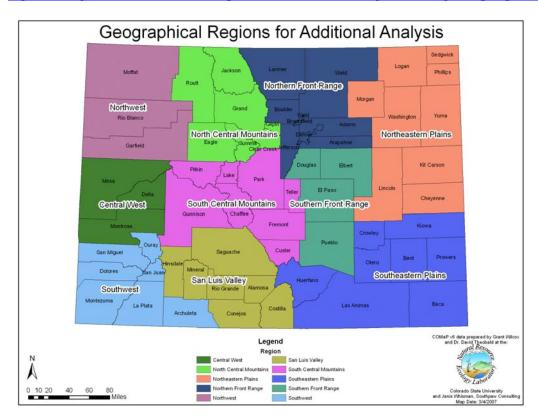


Figure 8: Regions of Colorado used to provide summarize findings from a regional perspective.

Northwest (Garfield. Moffat, & Rio Blanco)

The Northwest region totals 7,001,834 acres of which 67.0% are publicly owned, 0.8% are protected private lands, and 32.3% are private with no known legal protection mechanism (see map in <u>Appendix 14</u>).

Central West (Delta, Mesa, & Montrose)

The Central West region totals 4,314,778 acres of which 68.6% are publicly owned, 2.4% are protected private lands, and 29% are private with no known legal protection mechanism (see map in Appendix 15).

Southwest (Archuleta, Dolores, La Plata, Montezuma, Ouray, San Juan, & San Miguel)

The Southwest region totals 1,791,212 acres of which 65.0% are publicly owned, 1.7% are protected private lands, and 33.4% are private with no known legal protection mechanism (see map in Appendix 16).

North Central Mountains (Clear Creek, Eagle, Gilpin, Grand, Jackson, Routt & Summit)

The North Central Mountains region totals 3,827,359 acres of which 66.1% are publicly owned, 2.3% are protected private lands, and 31.3% are private with no known legal protection mechanism (see map in Appendix 17).

South Central Mountains (Chaffee, Custer, Fremont, Gunnison, Lake, Park, Pitkin, & Teller)

The South Central Mountains region totals 6,832,851 acres of which 67.1% are publicly owned, 2.0% are protected private lands, and 30.5% are private with no known legal protection mechanism(see map in Appendix 18).

San Luis Valley (Alamosa, Conejos, Costilla, Hinsdale, Mineral, Rio Grande, & Saguache)-

The San Luis Valley region totals 5,967,011 acres of which 63.1% are publicly owned, 3.2% are protected private lands, and 32.7% are private with no known legal protection mechanism (see map in Appendix 19).

Northern Front Range (Adams, Arapahoe, Boulder, Broomfield, Denver, Jefferson, Larimer, Weld)-

The Northern Front Range region totals 6,614,634 acres of which 29.3% are publicly owned, 2.1% are protected private lands, and 68.3% are private with no known legal protection mechanism (see map in Appendix 20).

Southern Front Range (Douglas, Elbert, El Paso, & Pueblo)-

The Southern Front Range region totals 4,618,637 acres of which 21.8% are publicly owned, 2.1% are protected private lands, and 76.1% are private with no known legal protection mechanism (see map in Appendix 21)

Northeastern Plains (Cheyenne, Lincoln, Logan, Kit Carson, Morgan, Phillips, Sedgwick, Washington, & Yuma)-

The Northeastern Plains region totals 10,110,547 acres of which 6.4% are publicly owned, 0.5% are protected private lands, and 93.0% are private with no known legal protection mechanism (see map in Appendix 22).

Southeastern Plains (Baca, Bent, Crowley, Huerfano, Kiowa, Las Animas, Otero & Prowers)-

The Southeastern Plains region totals 10,216,922 acres of which 16.7% are publicly owned, 3.0% are protected private lands, and 80.3% are private with no known legal protection mechanism (see map in Appendix 23).

GOCO project acreages and the number of projects for each region is shown in Table 7. Note that the number of GOCO projects does not total to 439 due to some projects having multiple entries and log numbers in the GOCO database.

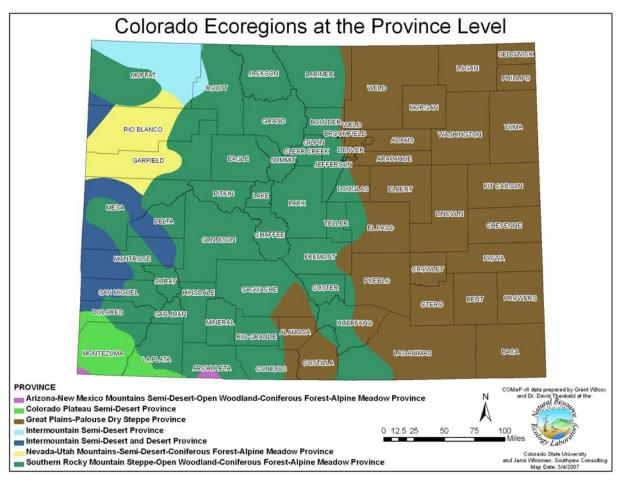
Table 7: GOCO project acres and number of projects per region

Region	GOCO Acres	Percentage	# of GOCO Projects
Central West	12,453	2.26%	34
North Central Mountains	21,251	3.86%	46
Northeastern Plains	21,187	3.84%	9
Northern Front Range	77,164	14.00%	104
Northwest	5,387	0.98%	5
San Luis Valley	191,055	34.67%	32
South Central Mountains	47,569	8.63%	79
Southeastern Plains	103,316	18.75%	20
Southern Front Range	41,813	7.59%	43
Southwest	29,933	5.43%	28
Totals	551,127		400

Ecoregional Analyses

We also summarized protected lands as a function of ecoregions, using Bailey's Ecoregions. ¹⁹ Bailey's Ecoregions divide terrestrial ecosystems at several different hierarchical levels based on common climatic and vegetation characteristics. We chose to map the analyses at the province level (Tables 8 and 9 identify each 'province' applicable to Colorado, and Figure 9 maps those provinces; also note that a large format, detailed version is provided in <u>Appendix 24</u> and as a PDF from the COMaP website).





¹⁹ http://www.nationalatlas.com/mld/ecoregp.html

Table 8 provides a listing of general land ownership acres in each ecoregion, as well as GOCO project acreage in each region which is shown as Table 9.

Table 8: General land ownership in acres for Colorado Ecoregions

Ecoregion	Federal	State	Local	Land Trust/NGO	Private Protected	Private	Total
Arizona-New Mexico Mountains Semi-Desert-Open Woodland-Coniferous Forest- Alpine Meadow Province	68,348	622	0	0	807	25,482	95,258
Colorado Plateau Semi- Desert Province	931,538	13,135	0	0	14,684	586,821	1,546,178
Great Plains-Palouse Dry Steppe Province Intermountain Semi-Desert Province	1,496,462 784,132	2,132,557	105,664	79,712 344	463,499 8,769	24,788,116	29,066,011
Intermountain Semi-Desert and Desert Province	1,984,340	35,907	1,626	611	25,676	806,055	2,854,216
Nevada-Utah Mountains- Semi-Desert-Coniferous Forest-Alpine Meadow Province	1,781,636	48,683	0	0	13,664	1,015,793	2,859,776
Southern Rocky Mountain Steppe-Open Woodland- Coniferous Forest-Alpine Meadow Province	17,839,848	852,665	242,577	65,562	757,659	8,723,820	28,482,132
Total	24,886,304	3,237,574	349,867	146,230	1,284,759	36,714,730	66,619,463

Table 9: GOCO project acreage in each Ecoregion

Ecoregion Province	Acres
Arizona-New Mexico Mountains Semi-Desert-Open Woodland-Coniferous Forest-	
Alpine Meadow Province	0
Colorado Plateau Semi-Desert Province	841
Great Plains-Palouse Dry Steppe Province	286,322
Intermountain Semi-Desert Province	2,011
Intermountain Semi-Desert and Desert Province	5,975
Nevada-Utah Mountains-Semi-Desert-Coniferous Forest-Alpine Meadow Province	5,106
Southern Rocky Mountain Steppe-Open Woodland-Coniferous Forest-Alpine	
Meadow Province	250,873
Total	551,127

Questions not addressed

This assessment did not address open space categories for all federal, state and local lands. Multiple use lands such as those managed by the Bureau of Land Management and US Forest Service do not fit into the categories currently prescribed by GOCO. Further analysis to categorize open space types for these lands could be done in a subsequent analysis after developing rules and definitions to be used. Such an effort is likely to require several months due to the need for adequate stakeholder input on how those definitions would be developed.

Additionally, a few small data gaps related to conservation easements likely remain in the inventory. Because we were not directed by GOCO to visit all counties on the Priority 2 and Priority 3 list (Table 10), there may be a few unmapped conservation easements within those counties, though we anticipate the total acreage of these unmapped easements to be relatively minor (<1% of local protected lands in Colorado).

Table 10: Tier 2 and Tier 3 Counties not visited for this inventory

Priority 2	Priority 3
Alamosa	Conejos
Chaffee	La Plata
Costilla	Lake
Delta	Morgan
Eagle	Phillips
Elbert	San Juan
Fremont	Sedgwick
Grand	Teller
Hinsdale	Washington
Mineral	Yuma
Pitkin	
Pueblo	
Rio Grande	
Saguache	
San Miguel	

Other products of this Phase I assessment

- COMaP V6 Geodatabase including final, edit, and overlap datasets. Symbology layer files. Technical document and metadata describing the COMaP process and content.
- COMaP website displaying maps, reports and other supplementary COMaP information, www.nrel.colostate.edu/projects/comap
- Maps of general ownership and management in Adobe Acrobat (.pdf) format for download.
- Display of COMaP Geodatabase on the Colorado Division of Wildlife Natural Diversity Information Source interactive mapping website, www.ndis.nrel.colostate.edu
- Downloadable Google Earth format (.kml) files to allow viewing of GOCO projects in Google Earth.

Acknowledgements

We thank the Colorado Lottery and the GOCO Board for funding the inventory and Phase 1 analysis of open space in Colorado. Many thanks go to those who have provided advice and support including Dave Taylor, Ken Schauer, Steve Gregonis, Ron Thomas, Kei Sochi, Jon Kindler, Chris Johnson, Kris Larsen, Bill Martin, Rob Billerbeck, Pete Magee, Ed Russell, Shannon Sprott, Peter Sartucci, and Kerri Rollins.

Additional thanks go to the many organizations and agencies that have graciously contributed time and data to our project. These include the Bureau of Land Management, National Park Service, Bureau of Reclamation, US Forest Service, US Fish & Wildlife Service, Natural Resources Conservation Service, Colorado Division of Wildlife, Colorado State Parks, Colorado State Land Board, Denver Water Board, Foothills Park & Recreation District, and West Arapahoe Conservation District. The counties of Adams, Arapahoe, Boulder, Broomfield, Chaffee, Clear Creek, Costilla, Crowley, Douglas, Gunnison, Jefferson, Larimer, La Plata, Mesa, Montrose, Montezuma, Ouray, Otero, Pitkin, Pueblo, San Miguel, Summit, and Weld. The cities of Arvada, Avon, Boulder, Brighton, Colorado Springs, Crested Butte, Delta, Dillon, Erie, Fleming, Fort Collins, Frederick, Fruita, Golden, Greeley, Keenesburg, Kiowa, Lafayette, Lakewood, Loveland, Louisville, Montrose, Parker, Springfield, Vail, and Westminster. Animas Conservancy, Aspen Valley Land Trust, Black Canyon Regional Land Trust, Colorado Open Lands, Continental Divide Land Trust, Crested Butte Land Trust, Ducks Unlimited, Eagle Valley Land Trust, Estes Valley Land Trust, Gunnison Ranchland Conservation Legacy, La Plata Open Space Conservancy, Land Trust of the Upper Arkansas, Legacy Land Trust, Mesa Land Trust, Mountain Area Land Trust, Middle Park Land Trust, Montezuma Land Trust, Orient Land Trust, Palmer Land Trust, Rio Grande Headwaters Land Trust, Rocky Mountain Elk Foundation, Roaring Fork Conservancy, San Isabel Land Protection Trust, San Miguel Conservation Foundation, Southern Plains Land Trust, Southwest Land Alliance, The Conservation Fund, The Nature Conservancy, Trust for Public Land, Computer Terrain Mapping and the San Luis Valley GIS/GPS Authority.

Appendices

Appendix 1: Data confidence for each county in three categories (Local Parks & Open Space, Easements, Other Protected Lands (e.g. Homeowner's Associations, Rural Land Use Plans)

Appendix 2: Attributes that are collected for each parcel in the COMaP database.

Appendix 3: Management Code/Description List

Appendix 4: Map of acres of land protected by state and local governments, land trusts, and NGOs per county (includes privately-owned protected lands)

Appendix 5: Statewide map of general ownership

Appendix 6: Unmapped GOCO Projects

Appendix 7: General ownership acreages per county

Appendix 8: Map showing GOCO project acreage per county

Appendix 9: Easements holders and acreage of easements held

Appendix 10: Map showing conservation easement acreage per county

Appendix 11: Map of publicly owned and privately owned protected lands per county

Appendix 12: Map of geographical regions for additional analysis.

Appendix 13: Table of ownership acreages per geographical region

Appendix 14: Map of ownership and GOCO projects in the Northwest region

Appendix 15: Map of ownership and GOCO projects in the Central West region

Appendix 16: Map of ownership and GOCO projects in the Southwest region

Appendix 17: Map of ownership and GOCO projects in the North Central Mountain region

Appendix 18: Map of ownership and GOCO projects in the South Central Mountain region

Appendix 19: Map of ownership and GOCO projects in the San Luis Valley region

Appendix 20: Map of ownership and GOCO projects in the Northern Front Range region

Appendix 21: Map of ownership and GOCO projects in the Southern Front Range region

Appendix 22: Map of ownership and GOCO projects in the Northeastern Plains region

Appendix 23: Map of ownership and GOCO projects in the Southeastern Plains region

Appendix 24: Map of Bailey's Ecoregions in Colorado at the province level

Appendix 1: Data confidence for each county in three categories (Local Parks & Open Space, Easements, Other Protected Lands (e.g. Homeowner's Associations, Rural Land Use Plans)

Country	Local Parks & Open	Facements	Other Protected Land	
County	Space	Easements	(HOA, RLUP)	
Adams	High	Moderate	Low	
Alamosa	Low	Moderate	Low	
Arapahoe	High	Moderate	Low	
Archuleta	Moderate	High	Low	
Baca	Low	High	Low	
Bent	Low	High	Low	
Boulder	High	High	Moderate	
Broomfield	High	High	Moderate	
Chaffee	Low	Moderate	Low	
Cheyenne	Moderate	High	Low	
Clear Creek	Moderate	High	Low	
Conejos	Low	Low	Low	
Costilla	Moderate	Moderate	Low	
Crowley	Moderate	High	Low	
Custer	Low	High	Low	
Delta	High	Moderate	Low	
Denver	Low	Low	Low	
Dolores	Low	Moderate	Low	
Douglas	High	High	Moderate	
Eagle	Moderate	High	Low	
El Paso	High	High	Low	
Elbert	Low	High	Low	
Fremont	Low	Low	Low	
Garfield	Moderate	High	Low	
Gilpin	Moderate	High	Low	
Grand	Moderate	Moderate	Low	
Gunnison	High	High	High	
Hinsdale	Low	Low	Low	
Huerfano	Low	High	Low	
Jackson	Low	High	Low	
Jefferson	High	High	Moderate	
Kiowa	Moderate	High	Low	
Kit Carson	Moderate	High	Low	
La Plata	Moderate	High	Low	
Lake	Low	Low	Low	
Larimer	High	High	High	
Las Animas	Moderate	High	Low	
Las Animas Lincoln	Moderate	High	Low	
	Low	Low	Low	
Logan Mosa				
Mesa Minaral	High	High	Low	
Mineral Moffot	Low	Low	Low	
Montaguma	Moderate	High	Low	
Montezuma	Moderate	High	Low	
Montrose	High	High	Moderate	

County	Local Parks & Open Space	Easements	Other Protected Land (HOA, RLUP)
Morgan	Low	Low	Low
Otero	Moderate	High	Low
Ouray	Moderate	High	Low
Park	Low	High	Low
Phillips	Low	Low	Low
Pitkin	High	High	Low
Prowers	Moderate	High	Low
Pueblo	High	Moderate	Low
Rio Blanco	Moderate	High	Low
Rio Grande	Low	Low	Low
Routt	High	High	Low
Saguache	Low	Moderate	Low
San Juan	Moderate	Moderate	Low
San Miguel	High	High	Low
Sedgwick	Low	Low	Low
Summit	Moderate	High	Low
Teller	Moderate	Moderate	Low
Washington	Low	Low	Low
Weld	High	High	Low
Yuma	Low	Moderate	Low

Appendix 2: Attributes that are collected for each parcel in the COMaP database.

	Appendix 2: Attributes that are collected for each parcel in the COMaP database. Attributes of the COMaP Database		
Attribute Description			
NAME	Recognized name of feature		
OWNER	Primary land agency that owns a parcel – this is valuable attribute for display and quick queries. Note that private land owner names are not included in the database.		
MANAGER	Primary manager of feature – this is useful for creating general display maps and quick queries.		
OWNER_DETAIL	Detailed name of land agency owner		
MANAGER_DETAIL	Detailed name of manager		
MGMT_CODE	Five digit hierarchical code identifying primary management prescription/use. The list of codes is provided in Appendix 3.		
MGMT_DESCRIPTION	A description of the management type corresponding to the five-digit management code.		
PUBLIC_ACCESS	Level of public access: possible values are Yes, No, Restricted, Seasonal,		
PROTECTION_MECHANISM	Type of ownership as a proxy for level of protection. Possible values are agreement, conservation easement, covenants, deed restrictions, fee, lease, other easement type (hunt, fish, ski, stream, trail, regulatory, miscellaneous), right-of-way, special use permit, or combinations of the listed mechanisms.		
PROTECTION_TERM	Length of the protection through indicated mechanism		
PROTECTION_PROCESS	Any specific process applied to achieve the indicated protection (e.g. Wetlands Reserve Program). Current values are Conservation Development, Colorado Wetlands Initiative, Farm and Ranchlands Protection Program, Grassland Reserve Program, Homeowner's Association, North American Wetlands Conservation Act, National Migratory Bird Conservation Act, Purchase of Development Rights, Planned Urban Development, Rural Land Use Plan, Special Improvement Maintenance District, Subdivision, Wetlands Reserve Program, Wetland Mitigation, Springs Capital Improvements Program.		
EASEMENT_HOLDER	Entity holding any easement on the feature		
DATE_ESTABLISHED	Date feature was established (YYYYMMDD format)		
FUNDING_PARTNERS	Any organizations that contributed towards the protection of the property. This can have multiple entries.		
GOCO_FUNDING	Did GOCO funding assist in the property protection. Yes/No		
GOCO_OS_TYPE	Type of open space feature represented in the database (See Box 4 for details).		
GOCO_LOG	GOCO Log or identifier number for GOCO projects		
ALT_GOCO_LOG	Alternate GOCO Log number(s) for the project		
GOCO_PROJECT_NAME	Name of the project in the GOCO database (Useful for areas that have multiple names or titles)		
RECEPTION_NO	The reception number of the document filed at the County Clerk & Recorder's Office that placed legal protection mechanism on the property		
NOTES	Text notes that track conservation easement amendments or changes in ownership status after initial protection		
HOTLINK	URL website address related to feature		
SOURCE_DATA	Name of group that provided data and the name of the dataset		
SOURCE_DATE	Date of the source data for the feature		
SOURCE_SCALE	Scale of the source data		
ACRES	Calculated area of feature, in acres		
HECTARES	Calculated area of feature, in hectares		

Appendix 3: Management Code/Description List

Management Code	ment Code/Description List Management Description
10000	Federal Lands
10100	United States Postal Service (USPS)
10200	Federal Aviation Administration
10300	Department of Commerce
10400	Federal Bureau of Prisons
10500	USDA Agricultural Research Service
	3
11000	BLM - General
11100	Area of Critical Environmental Concern
11120	Area of Critical Environmental Concern/Outstanding Natural Area
11121	Area of Critical Environmental Concern/Natural Environmental Area
11122	Area of Critical Environmental Concern/Globally Important Bird Area
11123	Area of Critical Environmental Concern/Wilderness Study Area
11124	Area of Critical Environmental Concern/Research Natural Area
11125	Area of Critical Environmental Concern/National Natural Landmark
	Area of Critical Environmental Concern/Outstanding Natural Area/National
11130	Conservation Area
	Area of Critical Environmental Concern/Globally Important Bird Area/National
11131	Conservation Area
44400	Area of Critical Environmental Concern/Outstanding Natural Area/Wilderness
11132	Study Area Area of Critical Environmental Concern/Research Natural Area/Wilderness
11133	Study Area
11100	Area of Critical Environmental Concern/Research Natural Area/National
11134	Conservation Area
11190	Managed Botanical Areas (Non-Area of Critical Environmental Concern)
11200	National Monument
11220	National Monument/Wilderness Study Area
11300	National Conservation Area
11320	National Conservation Area/Wilderness
11400	Wilderness Area
11500	Wilderness Study Area
11600	Research Natural Area
11700	Congressional Designated Management Area
11800	National Natural or Historic Landmark
12000	Bureau of Reclamation (BOR)
12100	National Recreation Area
12200	Wildlife/Recreation Management Area
13000	US Fish and Wildlife Service - General
13100	NWR
13200	Waterfowl Production Area
13300	Wilderness
13400	Conservation Easement
13500	National Fish Hatchery
14000	US Forest Service

Management Code	Management Description
14100	Wilderness
14111	Wilderness Pristine
14112	Wilderness Primitive
14113	Wilderness Semi-Primitive
11110	Primitive recreation opportunity in area of low use and essentially unmodified
	natural environment w/in Congressionally designated & proposed wilderness.
14115	** Wilderness Management Recommendation Only
	Semiprimitve recreation opportunity in areas of moderate to low use within
44447	Congressionally designated and propsed wilderness. ** Wilderness
14117	Mangement Recommendation Only.
14120	Recommended for Wilderness
14125	Managed as Wilderness (GMUG)
14130	Backcountry Recreation
14131	Backcountry Recreation; Non-motorized
14132	Backcountry Recreation Non-motorized with Limited Motorized Use in Winter
14141	Core Habitats-Existing
14210	Special Interest Areas Limited Use and Interpretation
14220	Research Natural Areas
14310	Special interest areas. Emphasis on use or interpretation
14323	Municipal Watersheds Water Quality Emphasis
14325	Emphasizes the production of available water through vegetative manipulation and/or structural and nonstructural improvements.
14323	Backcountry
14331	Backcountry Motorized Recreation
14331	Backcountry Recreation; Non-Motorized with Winter Motorized
14361	Praire Woodland
14420	Scenic Areas
14421	Scenic Areas Scenic byways or railroads
14423	Scenic byways of famous Scenic Byways; Areas; Vistas; or Travel Corridors
14430	Dispersed Recreation
14432	Dispersed Recreation; High Use
14402	High-density day-use recreation setting. The area is closed to motorized
14435	vehicles use.
14440	Recreation Rivers; Designated and Eligible
14441	National Wild and Scenic Rivers System, eligible rivers
14442	National River System Scenic Rivers Designated and Eligible
14443	National River System, wild rivers designated and eligible
14445	Semi-primitive motorized recreation opportunities
14446	Roaded Natural and rural recreation opportunities
14447	Semi-primitive non-motorized recreation opportunities
	Semi-primitive motorized recreation opportunites, such as snowmobiling, 4-
	wheel driving and motorcycling, both on and off roads and trails. Range
14448	resource management provides sustained forage yield
4.4.4.0	Provides opportunity for nonmotorized recreation in a nonwilderness
14449	Semiprimitive setting.
14511	General Forest and Rangelands Forest Vegetation Emphasis
14512	General Forest and Rangelands Range Vegetation Emphasis
14513	Forest Products
14514	Forest Products and Dispersed Recreation

Management Code	Management Description	
14515	Timber management on slopes under 40%	
14516	Livestock grazing - improve forage composition	
14517	Livestock grazing - miprove lorage composition	
14317	Livestock grazing - Haintain torage composition Livestock grazing. Intensive grazing management systems are favored over	
14518	extensive systems.	
4.4540	Tree stand management on lands available, capable, and suitable for	
14519	production of a variety of commercial and noncommercial wood products.	
14520	Production and utilization of small roundwood of a size and quality suitable for products such as fuelwood, posts, poles, and props.	
14531	Fraser Experimental Station	
14532	Management of existing experimental forests.	
14540	Forested Flora and Fauna Habitats	
14541	Deer and Elk Winter Range	
14542	Bighorn Sheep Habitat	
14543	Elk Habitat	
14550	Forest Carnivores	
14551	Wildlife habitat management areas	
14552	Wildlife winter ranges	
14553	Big game winter range in non-forested areas	
14554	Big game winter range in forested areas	
14555		
14555	Emphasizes the management of forage and cover on big game winter ranges. Wildlife habitat needs and permits dispersed motorized and nonmotorized	
14560	recreation and sustained forage yield.	
14640	Mid-Composition-High Structure; Native Shortgrass Prairie	
14660	Grassland resource production	
14710	National Forest-Residential Intermix	
14821	Developed Recreation Complexes/ Sites	
14822	Ski-based resorts, existing and potential	
THOZZ	Existing winter sports, recreation opportunities focus on downhill skiing during	
	the winter and on dispersed recreation during the rest of the year. Cross	
14825	country skiing may occur.	
	Potential winter sports site. Sties are maintained for future downhill skiing. The	
	area is a natural appearing forest w/ subtle vegetation changes. Recreation	
14827	opps. focus on dispersed recreation uses	
14832	Designated Utility Corridors	
14840	Aspen management	
14842	Riparian area management	
14844	Special Interest Areas, Cultural Areas, and National Natural Landmarks	
15000	Department of Defense (DOD)	
15100	Ecologcial Reserve	
15200	National Wildlife Refuge Overlay	
15300	Special Resources Area/Research Natural Area	
15500	Army Corps of Engineers	
15600	Department of Energy	
16000	National Park Service - General	
16100	National Park	
16110	National Park - Wilderness Area	
16115	National Park - Wilderness Area/Research Natural Area	

Management Code	Management Description	
16120	National Park - Research Natural Area	
16125	National Park - Research Natural Area/World Heritage Site	
16130	National Park - World Heritage Site	
16135	National Park - World Heritage Site/National Register of Historic Places	
16140	National Park - National Register of Historic Places	
16185	National Park - Research Natural Area/National Register of Historic Places/World Heritage Site	
16195	National Park - Wilderness Area/National Register of Historic Places/World Heritage Site	
16200	National Monument	
16210	National Monument - Wilderness Area	
16215	National Monument - Wilderness Area/Research Natural Area	
16220	National Monument - Research Natural Area	
16225	National Monument - Research Natural Area/World Heritage Site	
16230	National Monument - World Heritage Site	
16235	National Monument - World Heritage Site/National Register of Historic Places	
16240	National Monument - National Register of Historic Places	
16285	National Monument - Research Natural Area/National Register of Historic Places/World Heritage Site	
16295	National Monument - Wilderness Area/National Register of Historic Places/World Heritage Site	
16300	National Preserve	
16310	National Preserve - Wilderness Area	
16315	National Preserve - Wilderness Area/Research Natural Area	
16320	National Preserve - Research Natural Area	
16325	National Preserve - Research Natural Area/World Heritage Site	
	-	
16330	National Preserve - World Heritage Site	
16335	National Preserve - World Heritage Site/National Register of Historic Places	
16340	National Preserve - National Register of Historic Places	
16385	National Preserve - Research Natural Area/National Register of Historic Places/World Heritage Site	
16395	National Preserve - Wilderness Area/National Register of Historic Places/World Heritage Site	
16400	National Historic Site	
16500	National Recreation Area	
16600	National Trail	
16700	National River & Wild Scenic Riverway	
16800	National Parkway	
16900	National Heritage Area	
16910	National Cemetery	
16920	National Seashore/Lakeshore	
16930	National Memorial	
20000	Native American Lands	
30000	State Lands - General	

Management Code	Management Description
31000	State Parks
0.000	
32000	State Land Board
32100	State Land Board Stewardship Trust Lands
02.00	
33000	Colorado Division of Wildlife - General
33100	State Wildlife Areas
33200	State Fish Hatchery/Unit
33300	State Administrative Area
33400	State Habitat Area
33500	State Recreation Area
33600	State Watchable Wildlife Area
00000	
34000	State University - General
34100	State University - Special Management
39000	Colorado Department of Transportation
51000	City Land - General
51100	City Parks
51101	City Parks - motorized uses
51102	City Parks - non-motorized uses
51110	City Dog Parks
51120	City Golf Course
51130	City Swimming Pool
51140	City Sport Facility/Recreation Center
51150	City Campground
51200	City Museum
51210	City Cemetery
51220	City Fairgrounds
51300	City Natural Area
51310	City Nature Center/Preserve
51400	City Forestland
51500	City Greenbelt
51600	City Trail/Trail Access
51601	City Trail - motorized uses
51602	City Trail - non-motorized uses
51700	City Wetland
51710	City Stormwater Area/Channel/Detention Pond
51720	City Watershed Area - Reservoir & Drainage
51730	City Watershed Area - Headwaters
51800	City Public Works/Facilities
51900	City Rangeland
51910	City Agriculture (dryland)
51920	City Agriculture (irrigated)
51999	City Land - Unknown
_	
52000	County Land - General

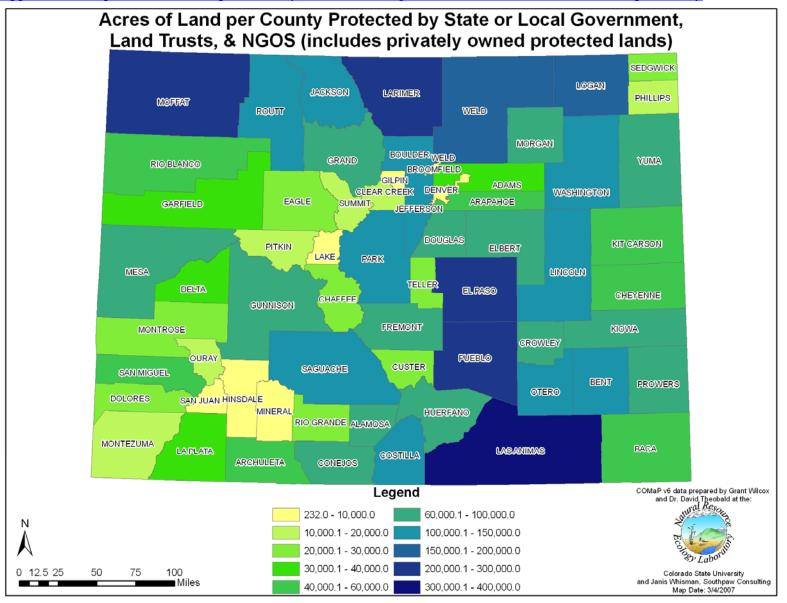
Management Code	Management Description
52100	County Parks
52101	County Parks - motorized uses
52102	County Parks - non-motorized uses
52110	County Dog Parks
52120	County Golf Course
52130	County Swimming Pool
52140	County Sport Facility/Recreation Center
52150	County Campground
52200	County Museum
52210	County Cemetery
52220	County Fairgrounds
52300	County Natural Area
52310	County Nature Center/Preserve
52400	County Forestland
52500	County Greenbelt
52600	County Trail/Trail Access
52601	County Trail - motorized uses
52602	County Trail - non-motorized uses
52700	County Wetland
52710	County Stormwater Area/Channel/Detention Pond
52720	County Watershed Area - Reservoir & Drainage
52730	County Watershed Area - Headwaters
52800	County Public Works/Facilities
52900	County Rangeland
52910	County Agriculture (dryland)
52920	County Agriculture (irrigated)
52999	County Land - Unknown
53000	Joint City/County Land - General
53100	Joint City/County Parks
53101	Joint City/County Parks - motorized uses
53102	Joint City/County Parks - non-motorized uses
53110	Joint City/County Dog Parks
53120	Joint City/County Golf Course
53130	Joint City/County Swimming Pool
53140	Joint City/County Sport Facility/Recreation Center
53150	Joint City/County Campground
53200	Joint City/County Museum
53210	Joint City/County Cemetery
53220	Joint City/County Fairgrounds
53300	Joint City/County Natural Area
53310	Joint City/County Nature Center/Preserve
53400	Joint City/County Forestland
53500	Joint City/County Greenbelt
53600	Joint City/County Trail/Trail Access
53601	Joint City/County Trail - motorized uses
53602	Joint City/County Trail - non-motorized uses

Management Code	Management Description
53700	Joint City/County Wetland
53710	Joint City/County Stormwater Area/Channel/Detention Pond
53720	Joint City/County Watershed Area - Reservoir & Drainage
53730	Joint City/County Watershed Area - Headwaters
53800	Joint City/County Public Works/Facilities
53900	Joint City/County Rangeland
53910	Joint City/County Agriculture (dryland)
53920	Joint City/County Agriculture (irrigated)
53999	Joint City/County Land - Unknown
54000	Regional (Metro District) Land - General
54100	Regional (Metro District) Parks
54101	Regional (Metro District) Parks - motorized uses
54102	Regional (Metro District) Parks - non-motorized uses
54110	Regional (Metro District) Dog Parks
54120	Regional (Metro District) Golf Course
54130	Regional (Metro District) Swimming Pool
54140	Regional (Metro District) Sport Facility/Recreation Center
54150	Regional (Metro District) Campground
54200	Regional (Metro District) Museum
54210	Regional (Metro District) Cemetery
54220	Regional (Metro District) Fairgrounds
54300	Regional (Metro District) Natural Area
54310	Regional (Metro District) Nature Center/Preserve
54400	Regional (Metro District) Forestland
54500	Regional (Metro District) Greenbelt
54600	Regional (Metro District) Trail/Trail Access
54601	Regional (Metro District) Trail - motorized uses
54602	Regional (Metro District) Trail - non-motorized uses
54700	Regional (Metro District) Wetland
54710	Regional (Metro District) Stormwater Area/Channel/Detention Pond
54720	Regional (Metro District) Watershed Area - Reservoir & Drainage
54730	Regional (Metro District) Watershed Area - Headwaters
54800	Regional (Metro District) Public Works/Facilities
54900	Regional (Metro District) Rangeland
54910	Regional (Metro District) Agriculture (dryland)
54920	Regional (Metro District) Agriculture (irrigated)
54999	Regional (Metro District) Land - Unknown
55000	School District Land - General
55100	School District Parks
55101	School District Parks - motorized uses
55102	School District Parks - non-motorized uses
55110	School District Dog Parks
55120	School District Golf Course
55130	School District Swimming Pool
55140	School District Sport Facility/Recreation Center

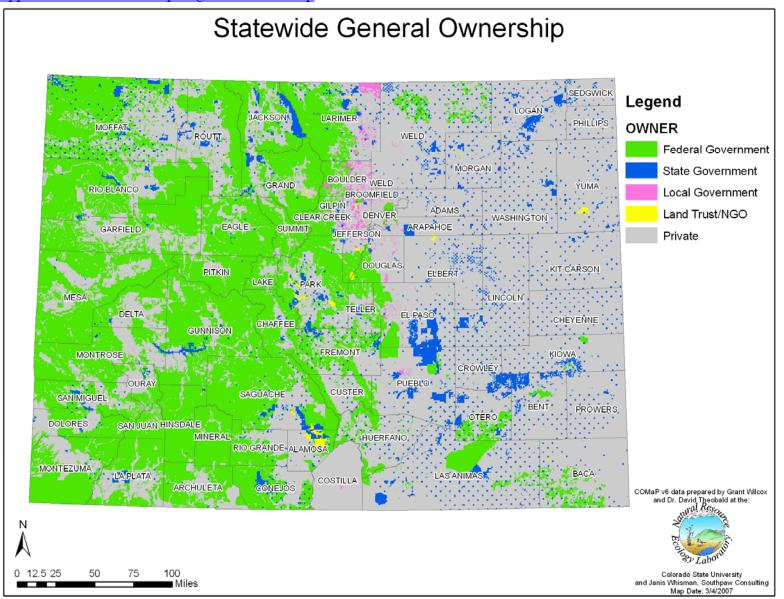
Management Code	Management Description
55150	School District Campground
55200	School District Museum
55210	School District Cemetery
55220	School District Fairgrounds
55300	School District Natural Area
55310	School District Nature Center/Preserve
55400	School District Forestland
55500	School District Greenbelt
55600	School District Trail/Trail Access
55601	School District Trail - motorized uses
55602	School District Trail - non-motorized uses
55700	School District Wetland
55710	School District Stormwater Area/Channel/Detention Pond
55720	School District Watershed Area - Reservoir & Drainage
55730	School District Watershed Area - Headwaters
55800	School District Public Works/Facilities
55900	School District Rangeland
55910	School District Agriculture (dryland)
55920	School District Agriculture (irrigated)
55999	School District Land - Unknown
56000	Other Special District Land - General
56100	Other Special District Parks
56101	Other Special District Parks - motorized uses
56102	Other Special District Parks - non-motorized uses
56110	Other Special District Dog Parks
56120	Other Special District Golf Course
56130	Other Special District Swimming Pool
56140	Other Special District Sport Facility/Recreation Center
56150	Other Special District Campground
56200	Other Special District Museum
56210	Other Special District Cemetery
56220	Other Special District Fairgrounds
56300	Other Special District Natural Area
56310	Other Special District Nature Center/Preserve
56400	Other Special District Forestland
56500	Other Special District Greenbelt
56600	Other Special District Trail/Trail Access
56601	Other Special District Trail - motorized uses
56602	Other Special District Trail - non-motorized uses
56700	Other Special District Wetland
56710	Other Special District Stormwater Area/Channel/Detention Pond
56720	Other Special District Watershed Area - Reservoir & Drainage
56730	Other Special District Watershed Area - Headwaters
56800	Other Special District Public Works/Facilities
56900	Other Special District Rangeland
56910	Other Special District Agriculture (dryland)

Management Code	Management Description
56920	Other Special District Agriculture (irrigated)
56999	Other Special District Land - Unknown
60000	Non-Governmental Lands
60100	Non-Governmental Park
60200	Non-Governmental Preserve
60600	Non-Governmental Trail
61000	National Land Trust Lands
61100	National Land Trust Park
61200	National Land Trust Preserve
61600	National Land Trust Trail
62000	Local Land Trust Lands
62100	Local Land Trust Park
62200	Local Land Trust Preserve
62600	Local Land Trust Trail
70000	Private Land - No Protection
71000	Private Land (w/ Protection)
71010	Private Land (w/ Protection) - Building Envelope
71020	Private Land (w/ Protection) - Outlot
74400	
71100	Private Park
71120	Privately Owned Golf Course
71130	Privately Owned Swimming Pool
71140	Privately Owned Sport Facility/Recreation Center
71150	Privately Owned Campground
71200	Privately Owned Museum
71210	Privately Owned Cemetery
71220	Privately Owned Fairgrounds

Appendix 4: Map of acres of land protected by state and local governments, land trusts, and NGOs per county



Appendix 5: Statewide map of general ownership



Appendix 6: Unmapped GOCO Projects

	9. Chinapped GOCOT		Closing	OS Acres	OS Acres		
County	Project Title	<u>Grantee</u>	<u>Date</u>	Proposed	Acquired	Log#	Reason for not being mapped
	San Miguel Land						
	Heritage Program, Phase						
San Miguel	IV (Hamilton Land Partnership)	San Miguel County	12/19/2006	514	534	06104b	Late 2006
Sair Miguei	Walker - High Creek Fen	Sair Wilguer County	12/19/2000	314	334	001040	Late 2000
	/ Colorado Wetlands	The Nature					Mapped but unable to determine
Park	Legacy	Conservancy	1/17/2002	40	40	98566	parcel with GOCO participation
	Centennial Valley SWA /						Manage III to a all a territoria
	Colorado Wetlands	Colorado Division of	_,,_,				Mapped but unable to determine
Weld	Initiative Legacy	Wildlife	5/19/1999	60	60	98585	parcel with GOCO participation
	Higel - Mt. Pleasant / Colorado Wetlands	Colorado Division of					Mapped but unable to determine
Alamosa	Legacy	Colorado Division of Wildlife	5/19/1999	120	120	98587	parcel with GOCO participation
Alamosa	Higel Ranch Wetland /	vviidille	3/13/1333	120	120	90307	pareer with eeee participation
	Colorado Wetlands	Colorado Division of					Mapped but unable to determine
Alamosa	Initiative Legacy	Wildlife	5/13/2003	40	40	98039	parcel with GOCO participation
	Land Association DDOD	Colorado State					Mapped but unable to determine
Routt	Land Acquisition - DPOR / Yampa Legacy	Parks	6/30/1999	267	267	96836	parcel with GOCO participation
Routi	Middle Taylor Creek	rains	0/30/1999	207	201	90030	parcer with 3000 participation
Custer	Wetland Acquisition	Custer County	8/31/1998	43	43	96627	No information
	Colorado Wilderness	,					
	Inholdings Loan Fund	Wilderness Land					
Chaffee	(Loan)	Trust	8/19/1996	296	296	96609	No information
		South Platte River					
Danisar	Punt the Creek	Greenway Foundation	7/4/4005	0.02	0.02	95700	No information
Denver Las	Easement Purchase Spanish Peaks	Wilderness Land	7/1/1995	0.02	0.02	95700	NO IIIIOITTIALIOIT
Animas	Wilderness (Loan)	Trust	6/29/1995	224	224	95900	No information
,	Blue Lakes Parcel/Mt.	11000	5,25,1555	- <u>-</u>		00000	
	Sneffels Wilderness	Wilderness Land					
Ouray	(Loan)	Trust	7/31/1995	21	21	95902	No information
	Roxborough Buffer					_	Mannad but upable to determine
l	(Loan) - Southdowns	Colorado State	2/22/1225				Mapped but unable to determine
Douglas	Property, Phase 2	Parks	6/29/1995	625	628	95903	parcel with GOCO participation
Drowere	Great Plains Reservoir	Drowers County	0/13/1005	160	160	95512	No information
Prowers	Park Land Acquisition Twamore Farms Land	Prowers County	9/13/1995	100	160	90012	NO IIIIOIIIIAUOII
Morgan	Acquisition	City of Fort Morgan	12/21/2006	305	310	6408	Late 2006
Morgan	Highlandlake Farm	July of Fort Morgan	12,21,2000	- 500	3.0	0-100	
	Preservation Project						
Weld	(Litzenberger)	Town of Mead	12/22/2006	115	115	6416	Late 2006

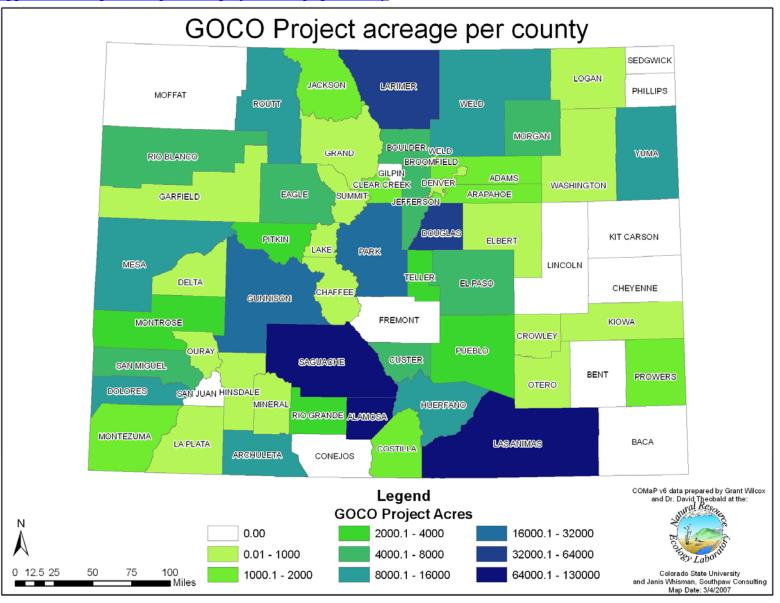
County	Project Title	<u>Grantee</u>	Closing Date	OS Acres Proposed	OS Acres Acquired	<u>Log #</u>	Reason for not being mapped
Custer	Hood Ranch Conservation Easement	San Isabel Land Protection Trust	12/28/2006	500	500	6107	Late 2006
Gunnison	Robbins Ranch (Reed Gulch) Conservation Easement	Gunnison Ranchland Conservation Legacy	11/8/2006	487	487	5403	Late 2006
Routt	Shiner Conservation Easement / CSCP Legacy	Colorado Division of Wildlife	10/11/2006	2148	2050	3903	Late 2006
Grand	Grand Lake Property Acquisition (Loan)	Rocky Mountain Nature Association	5/10/2002	40	40	2875	No information
Montezum a	Lazy F-W Ranch (White), Tract II / San Juan Skyway Large-Scale	Montezuma Land Conservancy	2/9/2007	0	67.79	5872b	Early 2007
	Mesa County Community Separator (Orchard Mesa Reserve (OMR) CE Project - East Orchard						
Mesa	Mesa)	Mesa County	12/21/2006	0	104.57	5125b	Late 2006

Appendix 7: General ownership acreages per county

		Land Britanto			0000			
County	Federal	State	Local	Land Trust/NGO	Private Protected	Private	Total	GOCO Projects
Adams	17,387	24,915	8,661	989	703	704,858	757,513	1,465
Alamosa	93,412	32,717	0	46,690	7,470	282,329	462,618	64,715
Arapahoe	4,255	43,456	9,534	696	2,944	453,427	514,311	1,057
Archuleta	552,411	2,936	11	0	40,428	271,477	867,263	11,028
Baca	205,582	34,864	3	1,293	9,446	1,385,927	1,637,115	0
Bent	26,704	132,508	0	0	5,850	821,223	986,286	0
Boulder	168,150	2,527	98,488	1,313	26,591	176,807	473,876	5,126
Broomfield	11	6	2,712	0	548	18,175	21,452	12
Chaffee	500,696	17,322	246	0	2,910	127,923	649,098	32
Cheyenne	0	48,023	0	0	2,893	1,089,570	1,140,485	0
Clear Creek	170,196	5,931	8,249	10	4,654	64,765	253,805	1,493
Conejos	489,145	66,206	0	0	2,519	267,742	825,613	0
Costilla	963	9	1,309	0	134,393	650,088	786,762	1,309
Crowley	3,318	63,132	80	0	35,870	409,683	512,082	2
Custer	175,963	8,902	0	0	16,656	271,717	473,237	5,087
Delta	406,809	5,108	391	0	25,301	298,026	735,634	217
Denver	2,515	171	59	0	2	96,810	99,556	48
Dolores	417,776	20,903	0	0	8,840	236,314	683,833	11,926
Douglas	140,621	11,685	16,480	7,301	52,176	310,668	538,930	34,658
Eagle	844,634	7,506	1,239	577	14,639	209,607	1,078,201	4,139
El Paso	205,187	182,208	16,619	576	6,294	951,227	1,362,111	4,025
Elbert	0	74,313	80	5,399	241	1,103,839	1,183,871	157
Fremont	457,457	66,758	0	0	4,997	451,956	981,168	0
Garfield	1,190,719	3,365	54	61	29,769	669,296	1,893,263	281
Gilpin	42,656	9,425	0	0	38	43,881	96,000	49
Grand	807,928	49,332	93	7,753	24,968	305,533	1,195,607	16,833
Gunnison	1,654,075	15,263	557	1,046	60,174	354,719	2,085,834	4
Hinsdale	685,058	2,450	0	0	641	31,365	719,514	11,409
Huerfano	217,252	40,999	157	475	52,574	707,531	1,018,990	1,555
Jackson	547,191	125,208	0	0	16,351	348,172	1,036,922	4,725
Jefferson	111,095	15,220	65,729	13,212	7,135	282,243	494,633	481
Kiowa	18,281	70,988	0	0	6,706	1,047,085	1,143,059	0
Kit Carson	0	49,500	0	0	1,726	1,332,641	1,383,868	0
La Plata	616,118	26,988	389	0	11,117	433,929	1,088,541	389
Lake	178,796	2,168	0	0	1,271	63,408	245,642	149
Larimer	818,757	84,807	94,045	1,931	61,026	623,602	1,684,169	51,341
Las Animas	327,844	224,411	0	0	164,871	2,337,772	3,054,898	89,597
Lincoln	1,954	133,269	0	0	9,718	1,509,257	1,654,197	0
Logan	313	154,364	34	0	6,765	1,019,172	1,180,648	321
Mesa	1,561,160	2,798	960	0	60,865	515,585	2,141,368	9,986
Mineral	523,957	18	0	0	4,801	31,877	560,653	822
Moffat	1,729,275	204,945	0	0	14,082	1,095,387	3,043,689	0
Montezuma	935,605	8,988	0	0	9,692	353,388	1,307,673	1,146
Montrose	978,899	3,368	630	611	17,515	436,752	1,437,776	2,250

County	Federal	State	Local	Land Trust/NGO	Private Protected	Private	Total	GOCO Projects
Morgan	713	54,389	160	801	8,780	762,723	827,566	5,081
Otero	173,118	125,222	58	0	8,406	504,928	811,732	553
Ouray	153,668	7,122	222	0	3,195	182,746	346,952	124
Park	723,047	86,334	32	21,870	33,996	548,388	1,413,666	19,525
Phillips	0	16,461	0	0	233	423,890	440,585	0
Pitkin	520,327	811	3,274	1,568	11,603	89,242	626,825	3,229
Prowers	746	40,860	0	0	21,599	989,555	1,052,761	1,275
Pueblo	120,206	230,332	7,064	0	26,788	1,149,334	1,533,724	2,972
Rio Blanco	1,516,637	42,022	0	0	12,667	493,555	2,064,881	5,106
Rio Grande	344,776	10,790	0	0	10,178	218,656	584,400	2,780
Routt	683,113	65,959	651	3,107	55,526	707,552	1,515,909	13,127
Saguache	1,432,837	83,443	0	10,223	30,949	469,998	2,027,451	121,424
San Juan	220,048	1,254	0	0	0	27,470	248,772	0
San Miguel	491,305	32,736	406	625	15,727	285,888	826,688	5,320
Sedgwick	113	26,775	0	0	2,728	322,121	351,737	0
Summit	311,202	117	4,181	3,499	11,424	65,660	396,084	888
Teller	155,846	17,037	2,749	0	5,950	175,799	357,380	2,714
Washington	271	105,423	0	0	1,393	1,507,858	1,614,945	19
Weld	207,893	154,781	4,261	326	23,062	2,178,799	2,569,122	13,390
Yuma	314	55,728	0	14,275	13,161	1,433,039	1,516,517	15,766
Totals	24,886,303	3,237,575	349,867	146,230	1,265,536	36,733,953	66,619,463	551,127

Appendix 8: Map showing GOCO project acreage per county



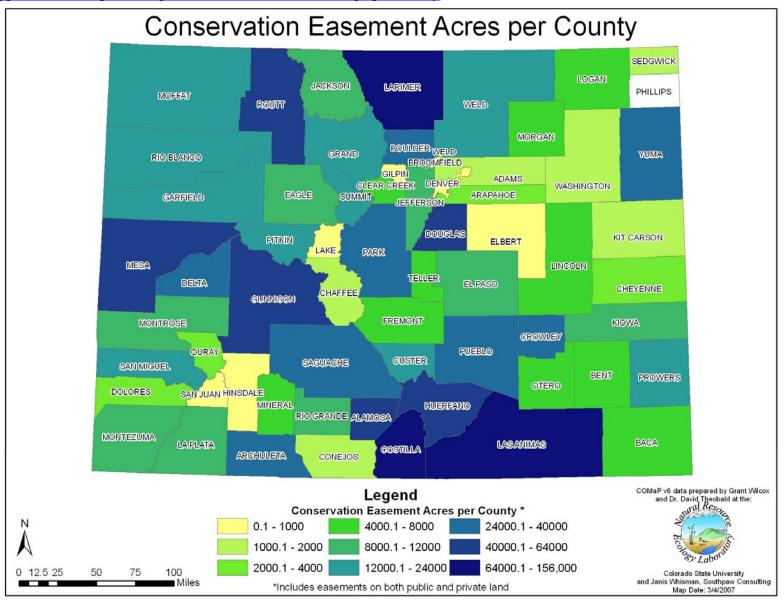
Appendix 9: Easements holders and acreage of easements held

Easement Holder Acres Adams County 131 131 American Farmland Trust, Inc. 14,334 2,232 Animas Conservancy 776 0 Arkansas Valley Preservation Land Trust 40 0 Aspen Valley Land Trust 40 0 Aspen Valley Land Trust City of Aspen 2 2 Aspen Valley Land Trust City of Aspen 2 2 Black Canyon Regional Land Trust 33,488 155 Boulder County/City of Boulder 456 0 Boulder County/City of Boulder 456 0 Boulder County/Town of Erie 19 0 Boulder County/Town of Erie 19 0 Boulder County/Inknown 626 0 Centennial Land Trust 3,147 3,147 City of Fort Collins 15,045 14,684 City of Fort Collins 15,045 14,684 City of Fort Collins The Nature Conservancy 4,547 339 City of Fort Collins The Nature Conservancy 4,547 4,547 City of Lafaye	Appendix 9: Easements holders and acreage of easements held		GOCO
American Farmland Trust, Inc. 14,334 2,232 Animas Conservancy 776 0 Arkansas Valley Preservation Land Trust 40 0 Aspen Center for Environmental Studies 1177 0 Aspen Valley Land Trust City of Aspen 2 0 Aspen Valley Land Trust Vicity of Aspen 2 0 Black Canyon Regional Land Trust 33,488 155 Boulder County City of Boulder 456 0 Boulder County/City of Boulder 456 0 Boulder County/Town of Erie 19 0 Boulder County/Unknown 626 0 Centennial Land Trust 3,147 3,147 City of Boulder 4,277 339 City of Fort Collins 15,045 14,684 City of Fort Collins 15,045 14,684 City of Fort Collins The Nature Conservancy 4,547 4,547 City of Fort Collins 15,045 14,684 City of Fort Collins 15,045 14,684 City of Fort Collins 164 164	Easement Holder	Acres	Acres
Animas Conservancy	Adams County	131	131
Arkansas Valley Preservation Land Trust 40 0 Aspen Center for Environmental Studies 177 0 Aspen Valley Land Trust 14,788 441 Aspen Valley Land Trust 33,488 415 Boulder County Regional Land Trust 33,488 155 Boulder County/City of Boulder 456 0 Boulder County/City of Longmont 410 0 Boulder County/Town of Erie 19 0 Boulder County/Unknown 626 0 Centennial Land Trust 3,147 3,147 City of Boulder 4,277 339 City of Boulder 4,277 339 City of Fort Collins 15,045 14,684 City of Fort Collins/The Nature Conservancy 4,547 4,547 City of Greeley 164 164 City of Iongmont 567 552 City of Longmont 567 552 City of Loveland 1,870 1,671 City of Parker 29 29 29 Colorado Cattlemen's Agricult	American Farmland Trust, Inc.	14,334	2,232
Aspen Center for Environmental Studies 177 0 Aspen Valley Land Trust 14,788 441 Aspen Valley Land Trust/City of Aspen 2 0 Black Caryon Regional Land Trust 33,488 155 Boulder County, City of Boulder 456 0 Boulder County/City of Longmont 410 0 Boulder County/Town of Erie 19 0 Boulder County/Inknown 626 0 Centennial Land Trust 3,147 3,147 City of Fort Collins 15,045 14,684 City of Fort Collins 15,045 14,684 City of Fort Collins 15,045 14,684 City of Fort Collins/The Nature Conservancy 4,547 4,547 City of Greeley 164 164 City of Lalayette 40 0 City of Longmont 567 552 City of Loweland 1,870 1,870 City of Loweland 1,870 1,871 City of Loweland 1,870 1,841 City of Division of Transportation<	Animas Conservancy		0
Aspen Valley Land Trust 441 Aspen Valley Land Trust (City of Aspen 2 0 Black Canyon Regional Land Trust 33,488 155 Boulder County (City of Boulder 456 0 Boulder County/City of Longmont 410 0 Boulder County/Inknown 626 0 Centennial Land Trust 3,147 3,147 City of Boulder 4,277 339 City of Fort Collins 15,045 14,684 City of Fort Collins/The Nature Conservancy 4,547 4,547 City of Fort Collins/The Nature Conservancy 4,547 4,547 City of Fort Collins/The Nature Conservancy 4,547 4,547 City of Lafayette 40 0 City of Lafayette 40 0 City of Lafayette 164 164 City of Lafayette 29 29 Colorado Division of Transportation 869 9 City of Parker 29 29 Colorado Division of Wildlife 11,875 0 Colorado Division of Wildlife	Arkansas Valley Preservation Land Trust	40	0
Aspen Valley Land Trust/City of Aspen 2 0	Aspen Center for Environmental Studies	177	
Black Canyon Regional Land Trust 33,488 155 Boulder County 18,027 2,041 Boulder County/City of Boulder 456 0 Boulder County/Town of Erie 19 0 Boulder County/Unknown 626 0 Boulder County/Unknown 626 0 Centennial Land Trust 3,147 3,147 City of Boulder 4,277 339 City of Fort Collins 15,045 14,684 City of Fort Collins/The Nature Conservancy 4,547 4,547 City of Fort Collins/The Nature Conservancy 164 164 City of Lafayette 40 0 City of Longmont 567 552 City of Longmont 567 552 City of Loyeland 1,870 1,870 City of Loyeland 1,870 1,871 City of Loyeland 1,870 1,871 City of Parker 29 29 Colorado Cattlemen's Agricultural Land Trust 199,643 93,817 Colorado Division of Wildlife 12	Aspen Valley Land Trust	14,788	441
Boulder County/City of Boulder	<u> </u>		
Boulder County/City of Longmont 410 0 Boulder County/Town of Erie 19 0 Boulder County/Town of Erie 19 0 Boulder County/Unknown 626 0 Centennial Land Trust 3,147 3,147 City of Boulder 4,277 339 City of Fort Collins 15,045 14,684 City of Fort Collins/The Nature Conservancy 4,547 4,547 City of Fort Collins/The Nature Conservancy 4,547 4,547 City of Lafayette 40 0 City of Longmont 567 552 City of Longmont 567 552 City of Loveland 1,870 1,671 City of Loveland 1,870 1,671 City of Parker 29 29 Colorado Division of Transportation 869 0 Colorado Division of Wildlife 124,916 11,950 Colorado Division of Wildlife Mesa Land Trust 11,875 0 Colorado Division of Wildlife Mesa Land Trust 11,875 0 Colo			
Boulder County/Town of Erie 19 0 Boulder County/Town of Erie 19 0 Boulder County/Unknown 626 0 Centennial Land Trust 3,147 3,147 City of Boulder 4,277 339 City of Fort Collins 15,045 14,684 City of Fort Collins/The Nature Conservancy 4,547 4,547 City of Fort Collins/The Nature Conservancy 4,547 4,547 City of Fort Collins/The Nature Conservancy 4,647 4,547 City of Fort Collins/The Nature Conservancy 4,547 4,547 City of Greeley 164 164 164 City of Lorelad 164 164 164 City of Lorelad 1,570 552 2 2 2 2 2 2 2 2 2 2 2 2 2 2 2 2 2 2 2 2 2 2 2 2 2 2 2 2 2 2 2 2	, and the second	·	2,041
Boulder County/Town of Erie 19 0 Boulder County/Unknown 626 0 Centennial Land Trust 3,147 3,147 City of Boulder 4,277 339 City of Fort Collins 15,045 14,684 City of Fort Collins/The Nature Conservancy 4,547 4,547 City of Greeley 164 164 164 City of Lafayette 40 0 0 City of Longmont 567 552 552 City of Loweland 1,870 1,671 City of Parker 29 29 29 29 Colorado Cattlemen's Agricultural Land Trust 199,643 39,817 Colorado Division of Wildlife 199,643 39,817 Colorado Division of Wildlife/Mesa Land Trust 199,643 39,817 Colorado Division of Wildlife/Mesa Land Trust 11,876 0 0 Colorado Division of Wildlife/Mesa Land Trust 11,875 0 0 0 0 0 0 0 0 0 0 0 0 0 1,950 0 <			0
Boulder County/Unknown 626 0 Centennial Land Trust 3,147 3,147 City of Boulder 4,277 339 City of Fort Collins 15,045 14,684 City of Fort Collins/The Nature Conservancy 4,547 4,547 City of Greeley 164 164 City of Lafayette 40 0 City of Longmont 567 552 City of Loveland 1,870 1,671 City of Parker 29 29 Colorado Cattlemen's Agricultural Land Trust 199,643 93,817 Colorado Division of Transportation 869 0 Colorado Division of Wildlife 124,916 11,955 Colorado Division of Wildlife 124,916 11,955 Colorado Historical Foundation 1 0 Colorado Historical Foundation 1 0 Colorado Wildlife Heritage Foundation 148,373 23,651 Colorado Wildlife Heritage Foundation 65,974 65,974 Continental Divide Land Trust 1,900 862 <			0
Centennial Land Trust 3,147 3,147 City of Boulder 4,277 339 City of Fort Collins 15,045 14,684 City of Fort Collins/The Nature Conservancy 4,547 4,547 City of Greeley 164 164 City of Lafayette 40 0 City of Longmont 567 552 City of Loveland 1,870 1,671 City of Parker 29 29 Colorado Cattlemen's Agricultural Land Trust 199,643 93,817 Colorado Division of Transportation 869 0 Colorado Division of Wildlife 124,916 11,950 Colorado Division of Wildlife/Mesa Land Trust 11,875 0 Colorado Pinards 11,875 0 Colorado Open Lands 148,373 23,651 Colorado State Parks 2,318 2,196 Colorado Wildlife Heritage Foundation 65,974 65,974 Confederated Tribes - Rogue - Table Rock and Associated Tribes 225 0 Continental Divide Land Trust 1,900 862	-		
City of Port Collins 4,277 339 City of Fort Collins/The Nature Conservancy 4,547 4,547 City of Greeley 164 164 City of Lafayette 40 0 City of Longmont 567 552 City of Loveland 1,870 1,671 City of Parker 29 29 Colorado Cattlemen's Agricultural Land Trust 199,643 93,817 Colorado Division of Transportation 869 0 Colorado Division of Wildlife 124,916 11,950 Colorado Division of Wildlife/Mesa Land Trust 11,875 0 Colorado Division of Wildlife/Mesa Land Trust 11,875 0 Colorado Division of Wildlife Mesa Land Trust 11,875 0 Colorado Open Lands 148,373 23,651 Colorado Wildlife Heritage Foundation 65,974 65,974 Colorado Wildlife Heritage Foundation 65,974 65,974 Continental Divide Land Trust 1,900 862 Crested Butte Land Trust 1,900 862 Crested Butte South Metro Di			
City of Fort Collins 15,045 14,684 City of Fort Collins/The Nature Conservancy 4,547 4,547 City of Greeley 164 164 City of Lafayette 40 0 City of Longmont 567 552 City of Longmont 1,870 1,671 City of Parker 29 29 Colorado Cattlemen's Agricultural Land Trust 199,643 93,817 Colorado Division of Transportation 869 0 Colorado Division of Wildlife 11,950 11,950 Colorado Division of Wildlife Mesa Land Trust 11,875 0 Colorado Open Lands 148,373 23,651 Colorado Open Lands 148,373 23,651 Colorado Wildlife Heritage Foundation 65,974 65,974 Colorado Wildlife Heritage Foundation 65,974 65,974 Confederated Tribes - Rogue - Table Rock and Associated Tribes 225 0 Continental Divide Land Trust 1,900 862 Crested Butte Land Trust 2,462 486 Crested Butte South Metro Distr		·	·
City of Fort Collins/The Nature Conservancy 4,547 4,547 City of Greeley 164 164 City of Lafayette 40 0 City of Longmont 567 552 City of Loveland 1,870 1,671 City of Parker 29 29 Colorado Cattlemen's Agricultural Land Trust 199,643 93,817 Colorado Division of Transportation 869 0 Colorado Division of Wildlife 124,916 11,950 Colorado Division of Wildlife/Mesa Land Trust 11,875 0 Colorado Division of Wildlife/Mesa Land Trust 11,875 0 Colorado Historical Foundation 1 0 Colorado Open Lands 148,373 23,651 Colorado Wildlife Heritage Foundation 65,974 65,974 Confederated Tribes - Rogue - Table Rock and Associated Tribes 225 0 Continental Divide Land Trust 1,900 862 Crested Butte Land Trust 1,900 862 Crested Butte South Metro District 7 0 Crowley County	•	·	
City of Greeley 164 164 City of Lafayette 40 0 City of Longmont 567 552 City of Loveland 1,870 1,671 City of Parker 29 29 Colorado Cattlemen's Agricultural Land Trust 199,643 93,817 Colorado Division of Transportation 869 0 Colorado Division of Wildlife 124,916 11,875 0 Colorado Division of Wildlife/Mesa Land Trust 11,875 0 0 Colorado Division of Wildlife Mildife Mesa Land Trust 11,875 0 0 Colorado Division of Wildlife Mildife Mesa Land Trust 11,875 0 0 Colorado Division of Wildlife Mildife Mesa Land Trust 11,875 0 0 Colorado Division of Wildlife Mildife M	,	·	•
City of Lafayette 40 0 City of Longmont 567 552 City of Loveland 1,870 1,671 City of Parker 29 29 Colorado Cattlemen's Agricultural Land Trust 199,643 93,817 Colorado Division of Transportation 869 0 Colorado Division of Wildlife 124,916 11,950 Colorado Division of Wildlife/Mesa Land Trust 11,875 0 Colorado Historical Foundation 1 0 Colorado Open Lands 148,373 23,651 Colorado State Parks 2,318 2,196 Colorado Wildlife Heritage Foundation 65,974 65,974 Confederated Tribes - Rogue - Table Rock and Associated Tribes 225 0 Continental Divide Land Trust 1,900 862 Crested Butte Land Trust 2,462 486 Crested Butte South Metro District 7 0 Crowley County 5,741 0 Douglas County Land Conservancy 9,405 3,104 Douglas County Land Conservancy 9,405 <td></td> <td>·</td> <td>·</td>		·	·
City of Longmont 567 552 City of Loveland 1,870 1,671 City of Parker 29 29 Colorado Cattlemen's Agricultural Land Trust 199,643 93,817 Colorado Division of Transportation 869 0 Colorado Division of Wildlife 124,916 11,950 Colorado Division of Wildlife/Mesa Land Trust 11,875 0 Colorado Historical Foundation 1 0 Colorado Open Lands 148,373 23,651 Colorado State Parks 2,318 2,196 Colorado Wildlife Heritage Foundation 65,974 65,974 Confederated Tribes - Rogue - Table Rock and Associated Tribes 225 0 Continental Divide Land Trust 1,900 862 Crested Butte Land Trust 2,462 486 Crested Butte South Metro District 7 0 Crowley County 5,741 0 Douglas County Land Conservancy 9,405 3,104 Douglas County Land Conservancy 1,005 820 Eagle Valley Land Trust <t< td=""><td>-</td><td></td><td></td></t<>	-		
City of Loveland 1,870 1,671 City of Parker 29 29 Colorado Cattlemen's Agricultural Land Trust 199,643 93,817 Colorado Division of Transportation 869 0 Colorado Division of Wildlife 124,916 11,950 Colorado Division of Wildlife/Mesa Land Trust 11,875 0 Colorado Historical Foundation 1 0 Colorado Open Lands 148,373 23,651 Colorado State Parks 2,318 2,196 Colorado Wildlife Heritage Foundation 65,974 65,974 Confederated Tribes - Rogue - Table Rock and Associated Tribes 225 0 Continental Divide Land Trust 1,900 862 Crested Butte Land Trust 2,462 486 Crested Butte South Metro District 7 0 Crowley County 5,741 0 Douglas County 19,437 6,473 Douglas County Land Conservancy 9,405 3,104 Douglas County Land Trust 4,769 2,849 El Paso County 1,551 <td></td> <td>+</td> <td></td>		+	
City of Parker 29 29 Colorado Cattlemen's Agricultural Land Trust 199,643 93,817 Colorado Division of Transportation 869 0 Colorado Division of Wildlife 124,916 11,950 Colorado Division of Wildlife/Mesa Land Trust 11,875 0 Colorado Division of Wildlife/Mesa Land Trust 11,875 0 Colorado Historical Foundation 1 0 Colorado Open Lands 148,373 23,651 Colorado State Parks 2,318 2,196 Colorado Wildlife Heritage Foundation 65,974 65,974 Confederated Tribes - Rogue - Table Rock and Associated Tribes 225 0 Continental Divide Land Trust 1,900 862 Crested Butte Land Trust 2,462 486 Crested Butte South Metro District 7 0 Crowley County 5,741 0 Douglas County Land Conservancy 9,405 3,104 Douglas County Land Conservancy 1,005 820 Eagle Valley Land Trust 4,769 2,849 El	· · · · · · · · · · · · · · · · · · ·		
Colorado Cattlemen's Agricultural Land Trust 199,643 93,817 Colorado Division of Transportation 869 0 Colorado Division of Wildlife 124,916 11,950 Colorado Division of Wildlife/Mesa Land Trust 11,875 0 Colorado Historical Foundation 1 0 Colorado Open Lands 148,373 23,651 Colorado State Parks 2,318 2,196 Colorado Wildlife Heritage Foundation 65,974 65,974 Continental Divide Land Trust 1,900 862 Crested Butte Land Trust 1,900 862 Crested Butte Land Trust 2,462 486 Crested Butte South Metro District 7 0 Crowley County 5,741 0 Douglas County 19,437 6,473 Douglas County Land Conservancy 1,005 820 Eagle Valley Land Trust 4,769 2,849 EI Paso County 1,551 0 Estes Valley Land Trust 8,338 3,233 Friends of Plains Conservation Center 956	-	·	•
Colorado Division of Transportation 869 0 Colorado Division of Wildlife 124,916 11,950 Colorado Division of Wildlife/Mesa Land Trust 11,875 0 Colorado Historical Foundation 1 0 Colorado Open Lands 148,373 23,651 Colorado State Parks 2,318 2,196 Colorado Wildlife Heritage Foundation 65,974 65,974 Confederated Tribes - Rogue - Table Rock and Associated Tribes 225 0 Continental Divide Land Trust 1,900 862 Crested Butte Land Trust 2,462 486 Crested Butte South Metro District 7 0 Crowley County 5,741 0 Douglas County 19,437 6,473 Douglas County Land Conservancy 9,405 3,104 Douglas County/Douglas County Land Conservancy 1,005 820 Eagle Valley Land Trust 4,769 2,849 El Paso County 1,551 0 Estes Valley Land Trust 8,338 3,233 Friends of Plains Conservation Cente			
Colorado Division of Wildlife 124,916 11,950 Colorado Division of Wildlife/Mesa Land Trust 11,875 0 Colorado Historical Foundation 1 0 Colorado Open Lands 148,373 23,651 Colorado State Parks 2,318 2,196 Colorado Wildlife Heritage Foundation 65,974 65,974 Confederated Tribes - Rogue - Table Rock and Associated Tribes 225 0 Continental Divide Land Trust 1,900 862 Crested Butte Land Trust 2,462 486 Crested Butte South Metro District 7 0 Crowley County 5,741 0 Douglas County 19,437 6,473 Douglas County Land Conservancy 9,405 3,104 Douglas County/Douglas County Land Conservancy 1,005 820 Eagle Valley Land Trust 4,769 2,849 El Paso County 1,551 0 Estes Valley Land Trust 8,338 3,233 Friends of Plains Conservation Center 956 956 Gilpin County 5		·	
Colorado Division of Wildlife/Mesa Land Trust 11,875 0 Colorado Historical Foundation 1 0 Colorado Open Lands 148,373 23,651 Colorado State Parks 2,318 2,196 Colorado Wildlife Heritage Foundation 65,974 65,974 Confederated Tribes - Rogue - Table Rock and Associated Tribes 225 0 Continental Divide Land Trust 1,900 862 Crested Butte Land Trust 2,462 486 Crested Butte South Metro District 7 0 Crowley County 5,741 0 Douglas County 19,437 6,473 Douglas County Land Conservancy 9,405 3,104 Douglas County/Douglas County Land Conservancy 1,005 820 Eagle Valley Land Trust 4,769 2,849 EI Paso County 1,551 0 Estes Valley Land Trust 8,338 3,233 Friends of Plains Conservation Center 956 956 Gilpin County 548 0	· · · · · · · · · · · · · · · · · · ·		
Colorado Open Lands 1 48,373 23,651 Colorado State Parks 2,318 2,196 Colorado Wildlife Heritage Foundation 65,974 65,974 Confederated Tribes - Rogue - Table Rock and Associated Tribes 225 0 Continental Divide Land Trust 1,900 862 Crested Butte Land Trust 2,462 486 Crested Butte South Metro District 7 0 Crowley County 5,741 0 Douglas County 19,437 6,473 Douglas County Land Conservancy 9,405 3,104 Douglas County/Douglas County Land Conservancy 1,005 820 Eagle Valley Land Trust 4,769 2,849 El Paso County 1,551 0 Estes Valley Land Trust 8,338 3,233 Friends of Plains Conservation Center 956 956 Gilpin County 548 0		·	
Colorado Open Lands 148,373 23,651 Colorado State Parks 2,318 2,196 Colorado Wildlife Heritage Foundation 65,974 65,974 Confederated Tribes - Rogue - Table Rock and Associated Tribes 225 0 Continental Divide Land Trust 1,900 862 Crested Butte Land Trust 2,462 486 Crested Butte South Metro District 7 0 Crowley County 5,741 0 Douglas County 19,437 6,473 Douglas County Land Conservancy 9,405 3,104 Douglas County/Douglas County Land Conservancy 1,005 820 Eagle Valley Land Trust 4,769 2,849 El Paso County 1,551 0 Estes Valley Land Trust 8,338 3,233 Friends of Plains Conservation Center 956 956 Gilpin County 548 0			_
Colorado State Parks 2,318 2,196 Colorado Wildlife Heritage Foundation 65,974 65,974 Confederated Tribes - Rogue - Table Rock and Associated Tribes 225 0 Continental Divide Land Trust 1,900 862 Crested Butte Land Trust 2,462 486 Crested Butte South Metro District 7 0 Crowley County 5,741 0 Douglas County 19,437 6,473 Douglas County Land Conservancy 9,405 3,104 Douglas County/Douglas County Land Conservancy 1,005 820 Eagle Valley Land Trust 4,769 2,849 EI Paso County 1,551 0 Estes Valley Land Trust 8,338 3,233 Friends of Plains Conservation Center 956 956 Gilpin County 548 0		· -	
Colorado Wildlife Heritage Foundation 65,974 65,974 Confederated Tribes - Rogue - Table Rock and Associated Tribes 225 0 Continental Divide Land Trust 1,900 862 Crested Butte Land Trust 2,462 486 Crested Butte South Metro District 7 0 Crowley County 5,741 0 Douglas County 19,437 6,473 Douglas County Land Conservancy 9,405 3,104 Douglas County/Douglas County Land Conservancy 1,005 820 Eagle Valley Land Trust 4,769 2,849 El Paso County 1,551 0 Estes Valley Land Trust 8,338 3,233 Friends of Plains Conservation Center 956 956 Gilpin County 548 0	·	·	· ·
Confederated Tribes - Rogue - Table Rock and Associated Tribes 225 0 Continental Divide Land Trust 1,900 862 Crested Butte Land Trust 2,462 486 Crested Butte South Metro District 7 0 Crowley County 5,741 0 Douglas County 19,437 6,473 Douglas County Land Conservancy 9,405 3,104 Douglas County/Douglas County Land Conservancy 1,005 820 Eagle Valley Land Trust 4,769 2,849 El Paso County 1,551 0 Estes Valley Land Trust 8,338 3,233 Friends of Plains Conservation Center 956 956 Gilpin County 26 0 Grand County 548 0		·	
Continental Divide Land Trust 1,900 862 Crested Butte Land Trust 2,462 486 Crested Butte South Metro District 7 0 Crowley County 5,741 0 Douglas County 19,437 6,473 Douglas County Land Conservancy 9,405 3,104 Douglas County/Douglas County Land Conservancy 1,005 820 Eagle Valley Land Trust 4,769 2,849 El Paso County 1,551 0 Estes Valley Land Trust 8,338 3,233 Friends of Plains Conservation Center 956 956 Gilpin County 26 0 Grand County 548 0		,	
Crested Butte Land Trust 2,462 486 Crested Butte South Metro District 7 0 Crowley County 5,741 0 Douglas County 19,437 6,473 Douglas County Land Conservancy 9,405 3,104 Douglas County/Douglas County Land Conservancy 1,005 820 Eagle Valley Land Trust 4,769 2,849 El Paso County 1,551 0 Estes Valley Land Trust 8,338 3,233 Friends of Plains Conservation Center 956 956 Gilpin County 26 0 Grand County 548 0	<u> </u>		_
Crested Butte South Metro District 7 0 Crowley County 5,741 0 Douglas County 19,437 6,473 Douglas County Land Conservancy 9,405 3,104 Douglas County/Douglas County Land Conservancy 1,005 820 Eagle Valley Land Trust 4,769 2,849 El Paso County 1,551 0 Estes Valley Land Trust 8,338 3,233 Friends of Plains Conservation Center 956 956 Gilpin County 26 0 Grand County 548 0		·	
Crowley County 5,741 0 Douglas County 19,437 6,473 Douglas County Land Conservancy 9,405 3,104 Douglas County/Douglas County Land Conservancy 1,005 820 Eagle Valley Land Trust 4,769 2,849 EI Paso County 1,551 0 Estes Valley Land Trust 8,338 3,233 Friends of Plains Conservation Center 956 956 Gilpin County 26 0 Grand County 548 0		2,402	
Douglas County 19,437 6,473 Douglas County Land Conservancy 9,405 3,104 Douglas County/Douglas County Land Conservancy 1,005 820 Eagle Valley Land Trust 4,769 2,849 El Paso County 1,551 0 Estes Valley Land Trust 8,338 3,233 Friends of Plains Conservation Center 956 956 Gilpin County 26 0 Grand County 548 0		5 7/1	
Douglas County Land Conservancy 9,405 3,104 Douglas County/Douglas County Land Conservancy 1,005 820 Eagle Valley Land Trust 4,769 2,849 El Paso County 1,551 0 Estes Valley Land Trust 8,338 3,233 Friends of Plains Conservation Center 956 956 Gilpin County 26 0 Grand County 548 0	, ,		-
Douglas County/Douglas County Land Conservancy 1,005 820 Eagle Valley Land Trust 4,769 2,849 El Paso County 1,551 0 Estes Valley Land Trust 8,338 3,233 Friends of Plains Conservation Center 956 956 Gilpin County 26 0 Grand County 548 0	-		
Eagle Valley Land Trust 4,769 2,849 El Paso County 1,551 0 Estes Valley Land Trust 8,338 3,233 Friends of Plains Conservation Center 956 956 Gilpin County 26 0 Grand County 548 0		·	
El Paso County 1,551 0 Estes Valley Land Trust 8,338 3,233 Friends of Plains Conservation Center 956 956 Gilpin County 26 0 Grand County 548 0		·	
Estes Valley Land Trust 8,338 3,233 Friends of Plains Conservation Center 956 956 Gilpin County 26 0 Grand County 548 0			_
Friends of Plains Conservation Center 956 956 Gilpin County 26 0 Grand County 548 0		·	
Gilpin County 26 0 Grand County 548 0			·
Grand County 548 0			
	· · · · · · · · · · · · · · · · · · ·		
- NATAN MARKAN AND TO AND THE STATE OF THE S	Greenlands Reserve	26,408	0

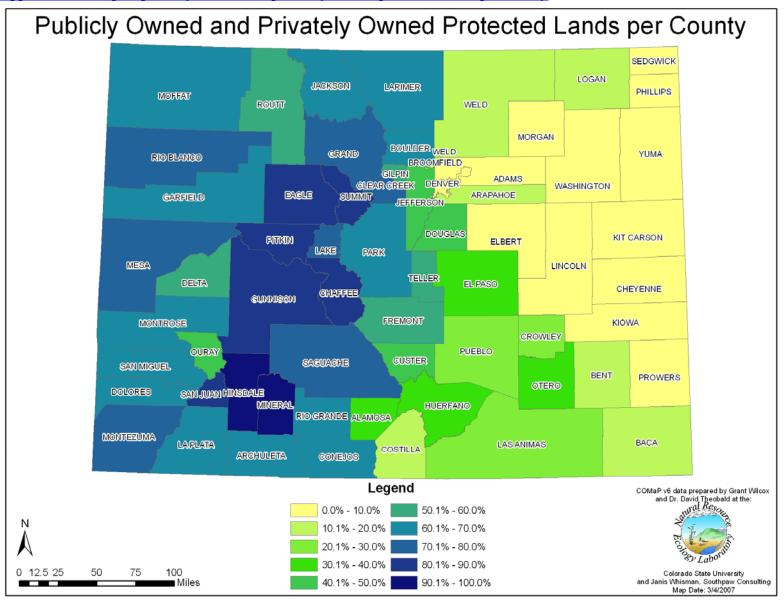
Easement Holder	Acres	GOCO Acres
Greenway Foundation	20	20
Historic Georgetown, Inc.	20	0
Humane Society of the United States Wildlife Land Trust	3	0
Jefferson County	3,296	837
Keep Pueblo Beautiful, Inc.	2,203	29
La Plata Open Space Conservancy	12,706	371
Land Trust of the Upper Arkansas	807	0
Larimer County	3,317	923
Larimer County/City of Fort Collins	205	0
Larimer County/Legacy Land Trust	786	786
Legacy Land Trust	17,647	8,570
Legacy Land Trust/Larimer County	3,853	3,853
Legacy Land Trust/City of Loveland	322	286
Lower Arkansas Valley Water Conservancy District	1,455	0
Mesa Land Trust	31,430	5,025
Middle Park Land Trust	3,512	0
Montezuma Land Conservancy	8,127	1,146
Mother Earth	27	0
Mountain Area Land Trust	5,297	1,490
National Park Service	2,036	20
Natural Resources Conservation Service	15,186	0
Noah Land Conservation	2,655	0
Noahs Crib	87	0
Otero County Land Trust	1,064	555
Palmer Land Trust	52,223	4,167
Pitkin County	1,103	0
Pitkin County/Aspen Valley Land Trust	4,305	2,920
Plano Land Trust Corporation	842	0
Rio Grande Headwaters Land Trust	5,679	3,092
Roaring Fork Conservancy	198	129
Rocky Mountain Biological Lab	32	0
Rocky Mountain Elk Foundation	107,531	10,059
San Isabel Land Protection Trust	12,319	1,900
San Miguel Conservation Foundation	6,402	2,326
Sand Creek Regional Greenway Partnership	33	33
Southern Plains Land Trust	762	0
Southwest Land Alliance	13,489	11
State of Colorado (Unknown Agency)	2,872	0
Summit County	6,103	0
The Alma Foundation	32	32
The Conservation Fund	7,452	5,714
The Conservation Fund/Douglas County	18,417	17,322
The Nature Conservancy	102,981	32,991
The White Charitable Trust	183	0
Town of Berthoud	24	0
Town of Crested Butte	678	446

Easement Holder	Acres	GOCO Acres
Trust for Land Restoration	1,231	124
Trust for Public Land	250	242
US Bureau of Land Management	4,779	2,263
United States of America (Unknown Agency)	34	0
Unknown	3,260	0
Weld County	117	0
West Arapahoe Conservation District	949	0
Wetlands America Trust, Inc. (non-profit arm of Ducks Unlimited,		
Inc.)	17,452	4,908
Yampa Valley Land Trust	36,051	13,329
Yampa Valley Land Trust/The Nature Conservancy	714	0
Total	1,274,268	372,423

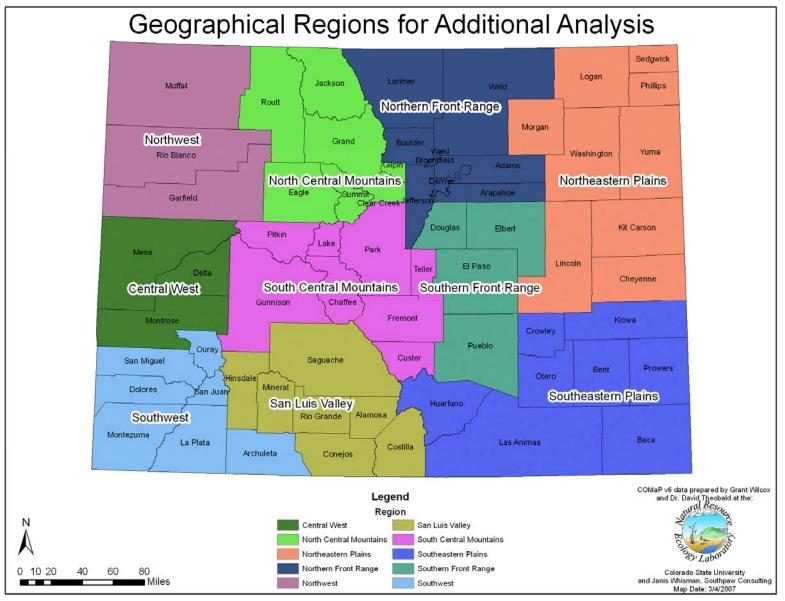
Appendix 10: Map showing conservation easement acreage per county



Appendix 11: Map of publicly owned and privately owned protected lands per county



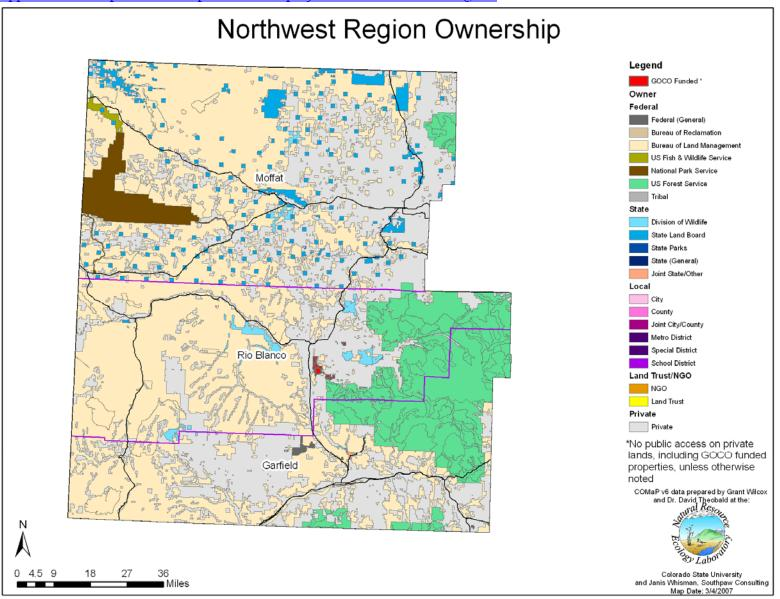
Appendix 12: Map of geographical regions for additional analysis.



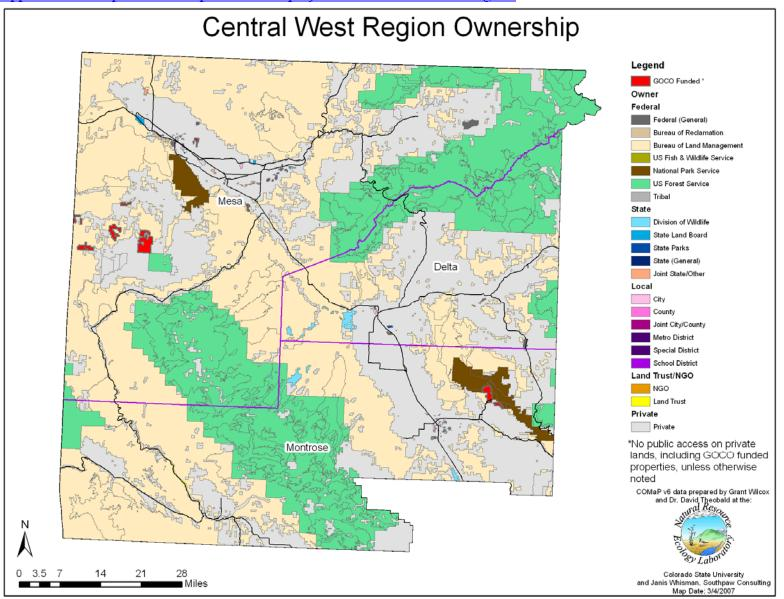
Appendix 13: Table of ownership acreages per geographical region

Owner		Region									
Federal	Northwest	Central West	Southwest	North Central Mountains	South Central Mountains	San Luis Valley	Northern Front Range	Southern Front Range	Northeastern Plains	Southeastern Plains	Totals
Bureau of Land Management	3,342,651	1,816,567	689,650	685,666	929,343	764,059	31,030	21,771	3,678	98,544	8,382,959
Bureau of Reclamation	74	1,144	1	0	484	963	0	0	0	0	2,666
US Fish & Wildlife Service	12,174	143	0	23,457	3,048	83,766	23,246	0	0	0	145,834
National Park Service	157,307	56,468	53,720	96,540	37,770	110,229	168,930	0	0	12,717	693,681
US Forest Service	917,802	1,070,041	1,882,816	2,599,959	3,389,390	2,611,132	1,078,714	269,118	0	599,976	14,418,949
Federal (BIA, DOD, DOC)	6,623	2,504	760,743	1,298	6,171	0	28,144	175,125	0	261,608	1,242,215
State											
Division of Wildlife	57,407	8,543	38,988	23,056	42,957	12,414	33,793		28,379	51,160	296,698
State Parks	52	436	7,902	12,315	495	340	5,248	2,375	2,172	1,247	32,581
State Land Board	191,095	1,252	51,721	226,653	157,948	182,879	253,979	479,108	607,666	677,360	2,829,661
State (DOT, Unknown Agency)	0	8	0	0	20	0	12,831	35	5,714	0	18,608
Joint State/Other	1,778	1,037	2,317	1,453	13,173	0	20,032	17,020	0	3,218	60,027
Local	•	,	,	,	,			,		,	,
City	54	1,536	892	5,576	3,085	0	144,109	21,605	187	178	177,223
County	0	254	137	6,864	3,641	1,309	123,416	16,928	0	58	152,607
Joint City/County	0	0	0	1,437	133	0	6,789			0	8,359
Metro District	0	0	0	10	0	0	3,299	462	0	0	3,771
School District	0	191	0	522	0	0	2,298	1,248	6	62	4,328
Special District	0	0	0	2	0	0	3,577		0	0	3,579
Land Trust/NGO											
Land Trust	0	612	625	2,129	4,352	56,914	2,251	767	15,076	1,768	84,493
NGO	61	0	0	12,818	20,133	0	16,216	12,510	0	0	61,737
Private											
Private Protected	56,518	103,681	88,999	127,602	137,556	190,951	141,235	85,498	47,398	305,321	1,284,759
Private	2,258,238	1,250,363	1,791,212	1,745,169	2,083,152	1,952,055	4,515,498	3,515,068	9,400,271	8,203,705	36,714,730
Total	7,001,834	4,314,779	5,369,722	5,572,528	6,832,850	5,967,011	6,614,634	4,618,637	10,110,547	10,216,922	66,619,463

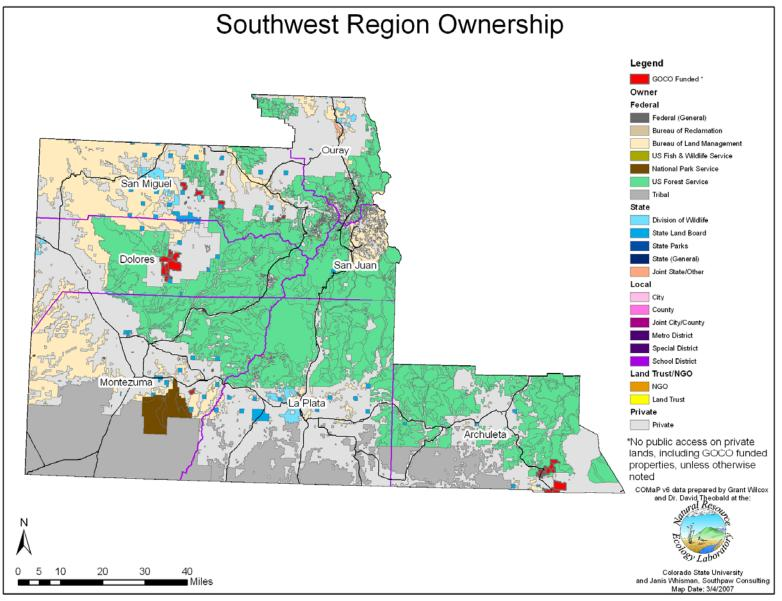
Appendix 14: Map of ownership and GOCO projects in the Northwest region.



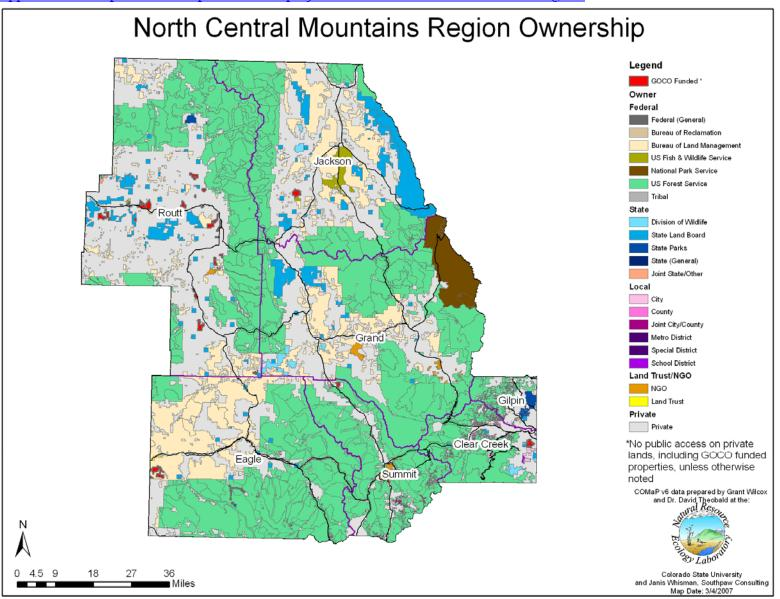
Appendix 15: Map of ownership and GOCO projects in the Central West region.



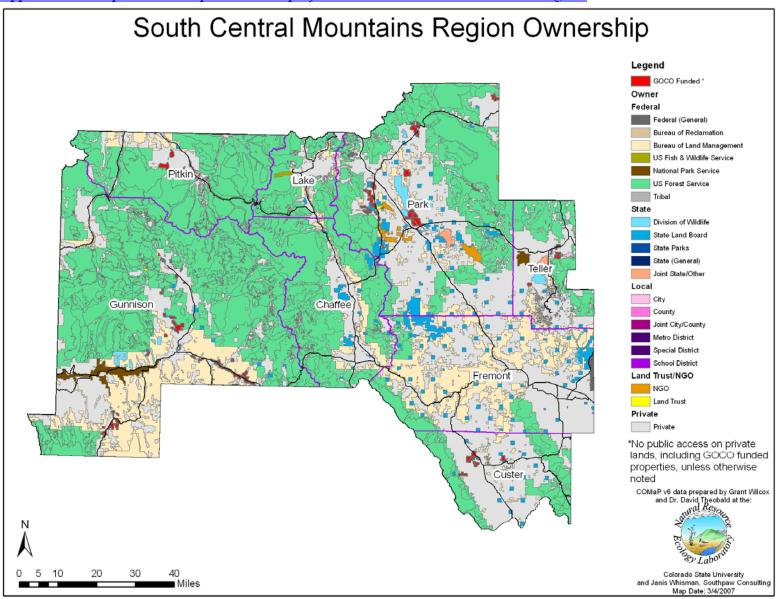
Appendix 16: Map of ownership and GOCO projects in the Southwest region.



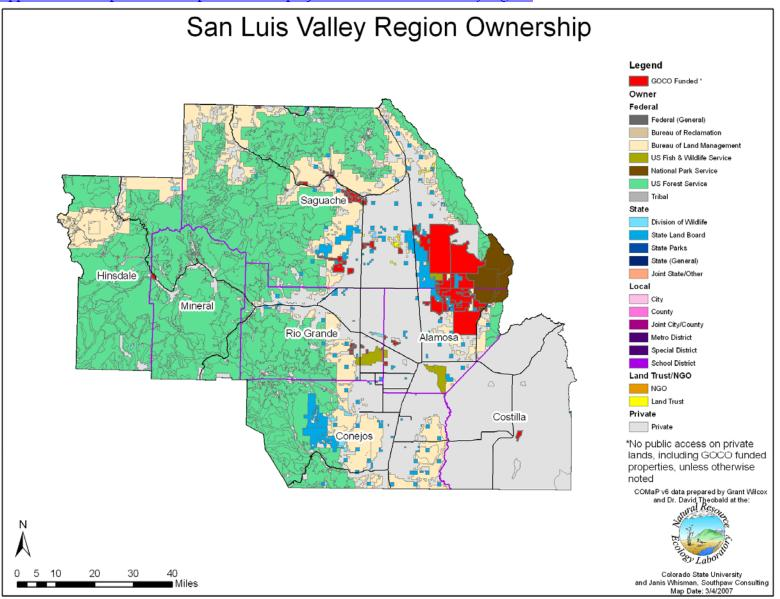
Appendix 17: Map of ownership and GOCO projects in the North Central Mountain region.



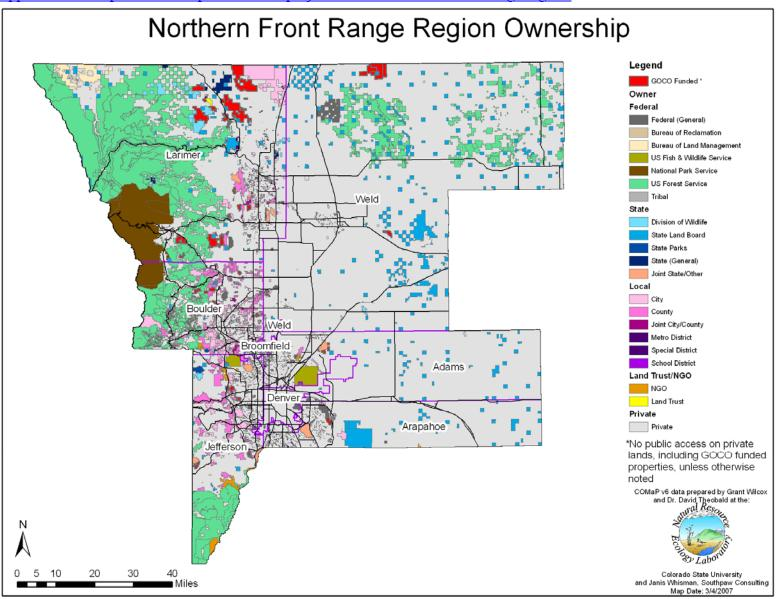
Appendix 18: Map of ownership and GOCO projects in the South Central Mountain region.



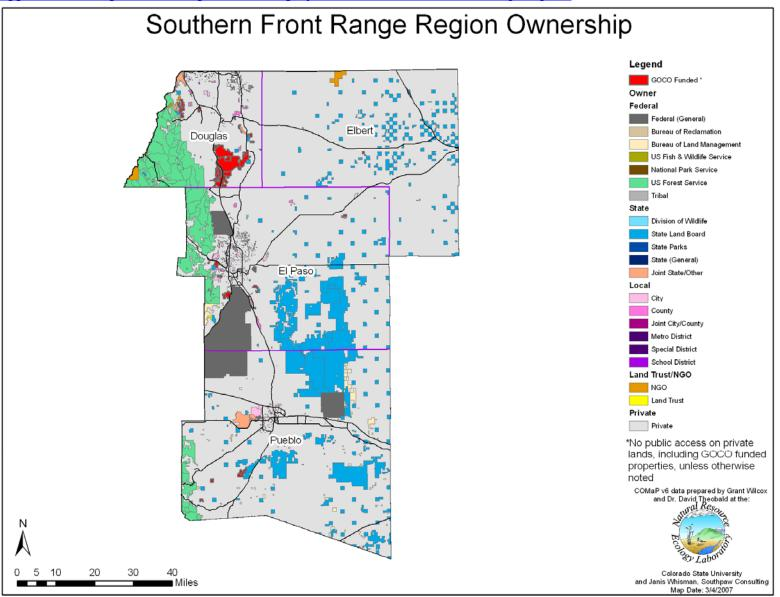
Appendix 19: Map of ownership and GOCO projects in the San Luis Valley region.



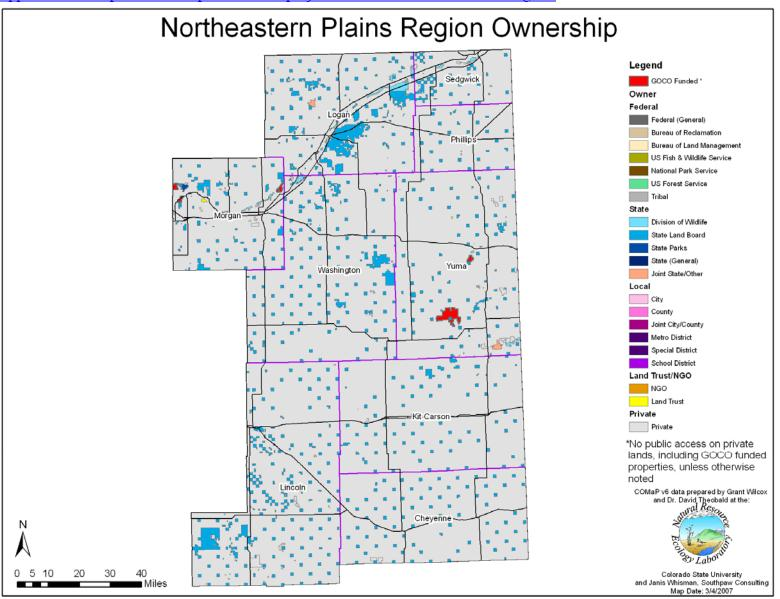
Appendix 20: Map of ownership and GOCO projects in the Northern Front Range region.



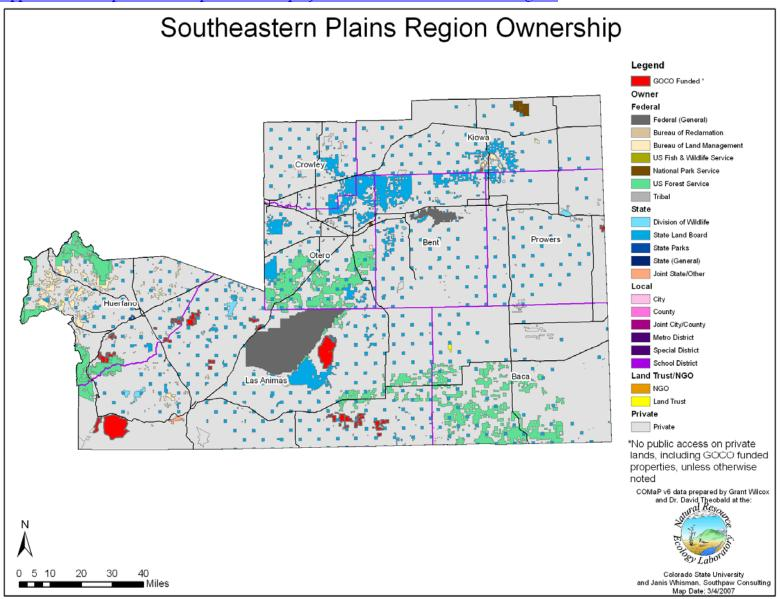
Appendix 21: Map of ownership and GOCO projects in the Southern Front Range region.



Appendix 22: Map of ownership and GOCO projects in the Northeastern Plains region.



Appendix 23: Map of ownership and GOCO projects in the Southeastern Plains region.



Appendix 24: Map of Bailey's Ecoregions in Colorado at the province level

