

What a Bargain! My annual pass gets me into all Colorado State - Parks for 12 months of outdoor fun! Now I can visit the parks any day or even take a quick break to relax after work.

Reminder:

Reserve campsites and cabins up to six months

in advance!


www.parks.state.co.us 800-678-CAMP (2267) or 303-470-1144



1313 Sherman Street, Room 618 Denver, CO 80203 303-866-3437

> Information in this brochure is subject to change.





50 & FABULOUS

Welcome to Colorado State Parks! We are proud that our remarkable park system has been providing visitors with memorable outdoor experiences for fifty years. As we celebrate our golden anniversary, we hope you'll discover personal favorites among our diverse landscapes and outstanding recreational venues. There's plenty to discover to keep visitors coming back for another fifty years. Ride the rapids, hit the trails or cast your line - there's no limit to finding the perfect outlet to get back to nature, every season of the year.





ENTRANCE PASSES

Entrance fees are charged at all Colorado State Parks. These fees are necessary to help offset the operating costs and may vary slightly from park to park. Typically entrance fees cover all occupants of a vehicle, though some parks may charge a per person fee (walk in or bicyclists). Cherry Creek State Park is also subject to an additional fee for the Cherry Creek Basin Water Quality Authority.

An economical way to enjoy all Colorado State Parks is to purchase an **annual pass** that allows you access to all state parks for 12 months from date of purchase. An annual park pass is used in lieu of a daily entrance pass. Discounted annual passes are available to Colorado residents who are 64 years and older, disabled or income eligible. Annual passes may be purchased at any state park, at www.parks.state.co.us/ parks store, a regional office or by calling

303-866-3437.

I want to visit each of Colorado's State Parks. Can't wait to get started and find out how wonderful Colorado's outdoors can be! I'll plan my trips carefully to get the most out of each visit and to experience all they have to offer.

17

7

Colorado State Parks



*Not open to the public

PARK DIRECTIONS

Arkansas Headwaters 719-539-7289 Recreation Area

AHRA Visitor Center - from the intersection of Highways 285/24, turn left/ south on Highway 285, drive 14 miles to Hwy 291, turn left, drive 8 miles to G St. turn left 1 block to Sackett Ave. turn left. AHRA Visitor Center - from the intersection of Hwys 50/291, turn north on Hwy 291 (1st St), go one mile one block past stop light to G St, turn right 1 block to Sackett Ave, turn left.

www.parks.state.co.us

Barr Lake 303-659-6005 from Denver, take I-76 east to exit 22, Bromley Lane. Go east approximately 1 mile to Picadilly Rd and drive south approximately 2 miles to the park

entrance on right.

970-354-7306 Bonny Lake from Burlington, drive north 23 miles on Hwy 385, then east on County Rd 2 or 3. The lake is 1.5 miles east of the highway.

Bovd Lake 970-669-1739

from I-25, take Hwy 34 west, turn north on Madison Ave. and follow the signs. The park is 1 mile east of Loveland.

Castlewood Canyon 303-688-5242 from I-25 at Castle Rock, turn east on Hwy 86, go 6 miles to Franktown, turn south on Hwy 83 (S. Parker Rd) and go 5 miles south to the park entrance.

Chatfield

from Denver, south on I-25, west on C-470, south on Wadsworth (Hwy 121), 1 mile, turn east into the Deer Creek entrance, Or from C-470 and Santa Fe (Hwv 85), go south on Hwv 85, turn west on Titan Pkwy, turn right on Roxborough Park Rd to Plum Creek entrance.

303-791-7275

Cherry Creek 303-690-1166 from I-225, go 1 mile south on Parker Rd, follow signs to east entrance of the park.

PARK DIRECTIONS (CONT.)

Cheyenne Mountain 719-576-2016 from I-25 exit South Academy (Exit 135) go west on Academy to Hwy 115. Go south on Hwy 115 to first traffic light at the Main Gate (Gate 1) of Fort Carson. Turn west at the light into the park entrance.

Crawford 970-921-5721 from Delta, take Hwy 92 east to Hotchkiss. Veer right on Hwy 92. Drive 10 miles to Crawford. The park is 1 mile south on

Hwy 92.

Eldorado Canyon 303-494-3943 from Hwy 36, take the Superior/Louisville exit (McCaslin Blvd), go south to CO 170, turn right (west) approximately 9 miles to and through Eldorado Springs. The park entrance is located on the west side of Eldorado Springs. Visitor Center is another mile west of entrance station.

Fleven Mile 719-748-3401 from Colorado Springs, take Hwy 24 west 38 miles to Lake George. Continue through Lake George 1 mile then turn left on County Rd 90 and follow pavement for 11 miles.

Elkhead Reservoir 970-276-2061 from Steamboat Springs, take Hwy 40 west approximately 41 miles to Moffat County road 29, go right another 5 miles to Moffat County road 28, turn right to reservoir access.

Golden Gate Canvon 303-582-3707 from I-25, take I-70 west. Exit Hwy 58, go 5 miles to Hwy 93. Go north 1.5 miles to Golden Gate Canvon Rd, turn left, then 13 miles to the Visitor Center.

Harvey Gap 970-625-1607 from Silt, travel west on Hwy 6 and 24 until you reach First St. Turn north on First St and travel 1.2 miles to Silt Mesa Rd Turn west and travel 0.7 miles to Harvey Gap Rd (County Rd 237). Turn north and follow Harvey Gap Rd 3.4 miles to the park.

Highline Lake 970-858-7208 from the I-70 Loma exit (CO Hwy 139), go north 6 miles to Q Rd, then west 1.2 miles to 11.8 Rd and north 1 mile to the park.

Jackson Lake 970-645-2551 from US Hwy 34 and I-76 interchange, take CO 39 north 7.25 miles through Goodrich, then go west on Y5 (follow the paved road) for 2.5 miles.

James M. Robb -970-434-3388 Colorado River

(Connected Lakes, Corn Lake, Fruita, Island Acres and Wildlife Area)

Connected Lakes - southwest portion of Grand Junction, from Hwy 340 (Broadway), travel northwest on Dike Rd 1.5 miles.

Corn Lake - exit 37 off I-70 to 32 Rd. turn south onto Hwy 141 and go

Fruita - 970-858-9188 - exit 19 off I-70. go 4/10 mile south on Hwy 340. Island Acres - 970-464-0548 - exit 47 off I-70; follow the signs. Wildlife Area - just west of Corn Lake, on D Rd, between 31 Rd and 30 1/4 Rd.

John Martin Reservoir 719-829-1801 from Pueblo, go 111 miles east on Hwy 50 to Hasty. Turn south on School St (County Rd 24) and go 3 miles to park entrance.

Lake Pueblo 719-561-9320 from I-25 at Pueblo, exit #101, go 2.5 miles west on Hwy 50. Turn south on Pueblo Blvd and go 4 miles to Thatcher Ave. Turn west and go 4 miles to park entrance.

from Walsenburg, go 3 miles west on Hwy 160.

970-493-1623 from Ft. Collins, take Hwy 287 north through LaPorte. At the Bellyue exit (County Rd 52E) turn left, drive 1 mile to

County Rd 23N. Turn left and go 1.4 miles to County Rd 25G. Turn right and go 1.6 miles to the park entrance.

970-533-7065 from Durango, take Hwy 160 west 27 miles to the town of Mancos. Go north on Hwy 184 approximately .25 mile and turn east onto County Rd 42 (Forest Service Rd 561). Go 4 miles and take County Rd N to the

from Colorado Springs, go 25 miles west on Hwy 24 to Divide. Go south on Hwy 67, 3.5 miles to the park entrance.

park entrance.

Navajo 970-883-2208

from Pagosa Springs, take US 160 west for 17 miles. Turn southwest on CO 151, go 18 miles to the town of Arboles. Go 2 miles south on County Rd 982. From Aztec, NM. take US 550 north, cross the state line and travel about 5 miles further north. Turn right on County Rd 310 towards Ignacio, go about 15 miles to the end of the road. Turn left, go 1 mile and right onto Hwy 151. Drive 17 miles to Arboles and south for 2 miles on County Rd 982.

North Sterling 970-522-3657 from the Sterling exit on I-76, go west on Chestnut St (US Hwy 6). Continue west via Platte St, turn right on N 3rd, go 4 blocks. Turn left on Broadway and go 4 blocks. Turn right on N 7th Ave, go 12 miles to the reservoir.

970-921-5721 from Glenwood Springs, take Hwy 82

south to Carbondale. At Hwy 133, go south 46 miles.

Pearl Lake 970-879-3922 from Steamboat Springs, go west 2 miles on Hwy 40 to County Rd 129. Turn north and go 23 miles to Pearl Lake Rd. Go east 2 miles to the park entrance.

Ridgway 970-626-5822 from Montrose, go 20 miles south on Hwy 550.

Rifle Falls 970-625-1607 from I-70 exit at Rifle, take Hwy 13 north through Rifle 3 miles. Turn right on Hwy 325 and go 9.8 miles.

Rifle Gap 970-625-1607 from I-70 exit at Rifle, take Hwy 13 north through Rifle 3 miles. Turn right on Hwy 325 and go 6 miles.

Roxborough 303-973-3959 take C-470 to the Wadsworth exit. Go

4.4 miles south to Waterton Rd, turn left and go 1.6 miles to North Rampart Range Rd. Turn right and proceed 2.3 miles to Roxborough Park Rd, turn left and go 1 block to the park access road. Drive 2.2 miles on the access road to reach the visitor center parking lot.

St. Vrain 303-678-9402 from I-25, go west on Hwy 119, turn north on County Rd 7. Park is located 7 miles east of Longmont.

San Luis 719-378-2020

from Walsenburg, take Hwy 160 west 60 miles. Take Hwy 150 north for 13.5 miles. Turn left on Six Mile Ln and go 8 miles. then north 1/8 mile to park entrance.

Spinney Mountain from Colorado Springs, take Hwy 24 west for 55 miles over Wilkerson Pass. Turn left on Park County Rd 23, go 2.8 miles. Turn right on County Rd 59 and go 1.1 miles to the park entrance.

Stagecoach 970-736-2436 from I-70 at Silverthorne, take Hwy 9 north 38 miles. Go west on Hwy 40 for 6 miles to Hwy 134. On Hwy 134 go west 27 miles to Hwy 131, go north 17 miles to County Rd 14 and follow signs.

970-723-8366 State Forest from Ft. Collins, go 75 miles west on Hwy 14. over Cameron Pass.

Steamboat Lake 970-879-3922 from Steamboat Springs, go west 2 miles on Hwy 40 to County Rd 129 (7-11 Store). Turn north, 25 miles to the Visitor Center.

Sweitzer Lake 970-874-4258 from Delta, go 1 mile south on Hwy 50. 20 miles north of Montrose on Hwy 50.

Sylvan Lake 970-328-2021 take I-70 to Eagle (exit 147), turn south, take the first right out of the roundabout onto Hwy 6. At next roundabout, turn right onto Sylvan Lake Road. Follow signs 10

miles to park. Trinidad Lake 719-846-6951

from I-25, take exit 13B east into Trinidad. Turn left at the four-way stop onto Nevada and cross the river. At the next four-way stop by the Welcome Center, turn left onto Hwy 12 and go three miles west to reach the park.

970-487-3407

from I-70, go south on Hwy 65 then east on Hwy 330 through Collbran. Continue 12 miles to the park entrance.

Yampa River 970-276-2061 all sites and the reservoir can be accessed from CO 40. From Steamboat or Craig take Hwy 40 to a specific site. The headquarters is located 2 miles west of

Havden, Elkhead Reservoir is located 10

miles east and north of Craig.

LEGEND OF SYMBOLS

Visitor Center Siking Trails Marina Birdwatching Off-Highway Vehicle Riding -T- Picnic Sites Boating (motorized) Rockclimbing Boating (non-motorized) abins Cabins Sailboarding ▲ Campsites Showers Camp Store Snowmobiling Snowtubing Fishina Geocaching Stables/Horse Rental Group Campground Æ Swimming TA Group Picnic Area Technical Rockclimbing ★ Hiking Trails Water-Skiing Horseback Trails Hunting Winter Camping Ice Fishing X-Country Skiing/Snowshoeing ズ Ice Skating Yurts

PARK PURSUITS

Laundry

The legend above indicates just some of the activities you can find at Colorado State Parks. Check the listing for each park or visit www.parks.state.co.us for more detailed information on specific activities. Here are a few tips to enjoy our parks, from peaks to plains, whether visiting for a day or for an extended stay at a campground, cabin or yurt.

On LAND

Colorado State Parks boasts more than 500 miles of **trails** statewide ranging from easy to strenuous, and paved to natural surface. Most trails are open to non-motorized activities - hiking, biking and horseback riding - but check with each park for trail use or visit www.parks. state.co.us. Some trails may be available for **snowmobile and off-highway vehicle** use or have access nearby.

Getting up close with **nature** is what makes our parks so popular. Most parks offer educational nature programs and many have interpretive displays giving information on the flora, fauna, geology and history of the area.

Remember to observe **wildlife** from a safe distance, and **pets** are allowed in most parks as long as they remain on a leash at all times. Check park listings or the Web site for more information on interpretive programs, wildlife watching and any pet restrictions.

In addition to campsites, cabins and yurts, you can find **backcountry shelters**, **group picnic shelters** and **group campsites** at a number of parks.

Whether planning a solo escape or a get together with family and friends, chances are good you will find the facilities you need at Colorado State Parks.

ON WATER

Many of our parks are a haven for swimming and boating. Keep in mind that every park varies in the type of boating allowed and whether or not swimming is permitted. Depending on the park, some allow motorboats and offer marinas and boat ramps, while others are open only for hand-carried vessels such as rafts, canoes or kayaks. Water lovers will be happy to note that a number of parks have seasonal swim beaches, though lifeguards are not typically present. Refer to each park's listing or our Web site for specific details.

Hours

Colorado State Parks are open every day of the year, weather permitting. Day-use areas are generally open from 5 a.m. to 10 p.m. Some day-use parks have closed gates at night; contact each park for hours of operation. When they are open, campgrounds are open 24 hours a day.

RESERVATIONS FOR CAMPING, CABINS, YURTS

Make the most of a funfilled, active day, by staying overnight, getting up early and doing it all over again! Reserve a spot early for campsites, cabins and yurts - summer weekends fill up quickly, and remember, many parks are open year round.

Reservations and cancellations can be made at www.parks.state.co.us
Reservations may also be made by calling 303-470-1144 in the Denver metro area or 1-800-678-CAMP (2267).

Reservations may be made six months to three days in advance of the arrival date. Campsites, cabins and yurts are charged by the number of nights reserved (similar to hotel room reservations).

A non-refundable reservation fee applies when booking campsites, cabins or yurts in advance. Any site not reserved is available on a first-come, first-serve basis.

Entrance fees apply at all parks in addition to camping and reservation fees.






Yurt at Ridgway Tom Wulf




Last night found me sound asleep in my tent after an active day of hiking. I enjoyed the peaceful nature of the trails and saw birds I'd never seen before. I need to pace myself – there's so much to do. I need to remember to take time to do nothing and just enjoy the world around me.

NDI AN



A VOLUNTEER?

Colorado State Parks as volunteer naturalists. us at 303-866-3437 or online at: volunteer



How Do I Become

benefits greatly from the ongoing support of a large number of dedicated volunteers. Many people around the state are already working with us campground hosts and trail crew members to name a few. Why not join us? Volunteer at the park of your choice by contacting www.parks.state.co.us/

CHN Fact

Can you name three of the hoofed mammals that live in Colorado's State Parks?



Widlife Watching

To LEARN MORE

For general information about Colorado State Parks, call (303) 866-3437 or any state park, regional office, or visit us online at www.parks.state.co.us.

State Parks Headquarters 1313 Sherman St., #618 Denver, CO 80203

High Plains Region 1313 Sherman St., #618 Denver. CO 80203

(303) 866-3437

(303) 866-3437

Rocky Mountain Region 361 32 Rd. Clifton, CO 81520 (970) 434-6862

Southeast Region 4255 Sinton Rd. Colorado Springs, CO 80907 (719) 227-5250





ARKANSAS HEADWATERS RECREATION AREA

Bring a raft, canoe or kayak to get the most out of your visit to Arkansas Headwaters Recreation Area. The river's spectacular views make the perfect backdrop for a white-water experience that is not to be missed.



Arkansas Headwaters Recreation Area 307 West Sackett Avenue Salida, CO 81201 ahra@state.co.us (719) 539-7289



Barr Lake's wetlands give birders a choice spot to view an astonishing variety of species, but there's more to Barr Lake than birds. Hiking trails and boating opportunities for boats with 10 horsepower or smaller motors, hand-propelled and sailing crafts make Barr Lake a great place to get away from the hustle and bustle of nearby Denver.





Barr Lake 13401 Picadilly Road Brighton, CO 80603 barr.lake@state.co.us (303) 659-6005





BONNY LAKE

Surrounded by prairie, Bonny Lake is Colorado's easternmost state park. It's an oasis for wildlife and people, a hidden treasure just waiting to be discovered by OHV enthusiasts, boaters, anglers, birders and others who want a quiet place to unwind.



Bonny Lake 30010 County Road 3 Idalia, CO 80735 bonny.lake.park@state.co.us (970) 354-7306

The plains, the mountains,

the foothills, the forests... even close to town. There's

a state park that's easy

to get to no matter

where I start. I just

my journal, plenty

of sunscreen, water,

appropriate clothes

and footwear, and

I'm off to explore.

n

11


need to pack my camera,

What amazes me about Colorado State Parks is the variety I find among them. The experiences at each park are so different, but all are enjoyable in their own ways. I rode the rapids at Arkansas Headwaters, hiked a canyon at Castlewood Canyon, then sat quietly and watched birds at Bonny Lake. All unique, all wonderful.

BOYD LAKE

Within an hour's drive of Denver and Fort Collins, Boyd Lake offers a coffee shop and a reservoir that's large enough to accommodate sailboats, motorboats or personal watercraft and still has room for waterfowl and other wildlife.





CASTLEWOOD CANYON

Castlewood Canyon's enchanting scenery gives hikers a taste of Colorado canyon country, nestled within the Black Forest. Scenic trails, picnic facilities and interpretive programs make Castlewood Canyon the perfect place to spend a day.





Boyd Lake 3720 North County Road 11-C Loveland, CO 80538 boyd.lake@state.co.us (970) 669-1739



Castlewood Canvon 2989 South Highway 83 Franktown, CO 80116-8612 castlewood.canyon@state.co.us (303) 688-5242

CHATFIELD

Chatfield offers the best of both worlds - trails for hikers. bikers and equestrians and a 1,550-acre lake for fishing, boating and swimming. Whether you prefer to explore the land or water, bring binoculars for some of the best birding in the metro area.






CHERRY CREEK

A quiet island in an urban sea, Cherry Creek provides a full range of activities. Camping, boating, fishing, hiking, horseback riding, birding - your outdoor interest can be satisfied here, just a stone's throw from downtown Denver.

CHEYENNE MOUNTAIN

Chevenne Mountain is one of Colorado's newest state parks. Hiking, biking, interpretive programs, wildlife, and bird watching abound. As a work in progress, some facilities are still under construction. Check out our Web site for the latest updates.





Chatfield 11500 North Roxborough Park Road Littleton, CO 80125 chatfield.park@state.co.us (303) 791-7275



Cherry Creek 4201 South Parker Road Aurora. CO 80014 cherry.creek.park@state.co.us (303) 690-1166




Chevenne Mountain 410 JL Ranch Heights Colorado Springs, CO 80926 cheyenne.park@state.co.us (719) 576-2016

LEOPARD FROG



I'm on my fourth visit to Lory. It's one of my favorites for a day hike, and now I've discovered their Corral Center Mounatain Bike Park - it's 💌 an awesome place to build my biking skills. Though I still have more parks to visit for the first time, Lory draws me back again and again. Each time I discover more, looking deeper into details. There are layers to Lory, like most of the parks, that beckon you for repeat visits.



CRAWFORD

Crawford exhibits the classic features of the Western Slope rugged beauty and outstanding views of geologic features like Needle Rock, surrounded by mountain valleys and expansive ranchlands.

ELDORADO CANYON

A climber's paradise, Eldorado Canyon's colorful canyon walls attract rock climbers from all over the world. Visitors can also enjoy hiking scenic trails, observing climbers balancing high above the canyon floor or picnicking next to beautiful South Boulder Creek.







Crawford PO Box 147 Crawford, CO 81415 crawford.park@state.co.us (970) 921-5721



Eldorado Canvon #9 Kneale Road, PO Box B Eldorado Springs, CO 80025 eldorado.park@state.co.us (303) 494-3943





and unobstructed views of

sunsets reflected in its waters.

ELEVEN MILE

a quiet getaway.

Fleven Mile

(719) 748-3401

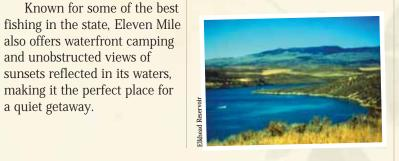
4229 County Road 92


Lake George, CO 80827

eleven.mile.park@state.co.us

ELKHEAD RESERVOIR

This 900-acre reservoir in the high desert of northwest Colorado provides a variety of water sports and wildlife recreation opportunities.





BLACK-EYED

SUSAN

GOLDEN GATE CANYON

Spectacular views surround Golden Gate Canyon no matter which direction you look. Visit Panorama Point scenic overlook for outstanding photographs, stay in a cabin or yurt or hike the trails to spot abundant wildlife.



Golden Gate Canvon 92 Crawford Gulch Road Golden, CO 80403 golden.gate.park@state.co.us

(303) 582-3707



Flkhead Reservoir PO Box 759

Havden, CO 81639 elkhead.reservoir@state.co.us (970) 276-2061

10 www.parks.state.co.us 1-800-678-CAMP or 303-470-1144

HARVEY GAP

If you're looking for the perfect spot for a one-day outing, Harvey Gap has just what you want. This day-use park offers easy access for water recreation and 30 tables to polish off your picnic when your fun in the sun is done.

HIGHLINE LAKE

Use Highline Lake as a home base to explore the area around Grand Junction. When you return to the lake, take your pick from a variety of activities including boating, swimming, fishing and birding before you settle into your campsite.



JACKSON LAKE

Jackson Lake's 2,500-acre lake has plenty of room for boats of all kinds, so hoist the main sail or rev up the engine and take advantage of the wide open spaces in northeastern Colorado.




JAMES M. ROBB -COLORADO RIVER

Enjoy a lazy day along the Colorado River at any of the five riverside sections that make up Colorado River State Park. Each section offers access to the river, trails. interpretive signing and some picnicking.



John Martin Reservoir offers year-round camping, great fishing, uncrowded boating waters, and diverse wildlife viewing. This park is located along the Colorado Birding Trail with hundreds of documented bird species. The adjacent state wildlife area provides a variety of hunting opportunities. Located along the Santa Fe Trail in the Lower Arkansas River Valley, John Martin Reservoir is an undiscovered sportsman's paradise in southeast Colorado.





LAKE PUEBLO

After tumbling as whitewater, the Arkansas River takes a breather at Lake Pueblo, creating an oasis in southern Colorado where cottonwood groves host a variety of wildlife along the shoreline. Enjoy the swim beach, camping, boating and lots more.





Harvey Gap c/o Rifle Gap State Park 5775 Highway 325, Rifle, CO 81650 rifle.gap.park@state.co.us (970) 625-1607



Highline Lake 1800 11.8 Road Loma, CO 81524 highline.park@state.co.us (970) 858-7208



Jackson Lake 26363 County Road 3 Orchard, CO 80649 jackson.lake@state.co.us (970) 645-2551




Colorado River PO Box 700 Clifton, CO 81520 colorado.river.park@state.co.us (970) 434-3388



John Martin Reservoir 30703 County Road 24 Hasty, CO 81044 john.martin.park@state.co.us (719) 829-1801



Lake Pueblo 640 Pueblo Reservoir Road Pueblo, CO 81005 lake.pueblo.park@state.co.us (719) 561-9320



LATHROP

In the shadow of the Spanish Peaks, Lathrop boasts two lakes, doubling the opportunity for boating, fishing and other water recreation. When the water fun is done, visit the interpretive center to learn more about the fascinating history of the area.

FWN Fact At which state park do over 100 species of butterflies gather each year?



LORY

With easy access from Fort Collins and trails galore, Lory is the perfect place to explore Front Range ecology on foot, mountain bike or horseback. amid the scenic red rocks and sage of the Front Range.



YOUNG JAY

MANCOS

Mancos offers year round recreation, from wakeless boating in summer to crosscountry skiing in winter. Its dramatic scenery makes this a special place no matter what the season.



╇ **┼**

Lathrop

70 County Road 502 Walsenburg, CO 81089 lathrop.park@state.co.us (719) 738-2376



Lory 708 Lodgepole Drive Bellvue. CO 80512 lory.park@state.co.us (970) 493-1623



Mancos 42545 County Road N Mancos, CO 81328 mancos.park@state.co.us (970) 533-7065



MUELLER

COLLARED LLZARD

Mueller

PO Box 39

Divide. CO 80814

(719) 687-2366


mueller.park@state.co.us

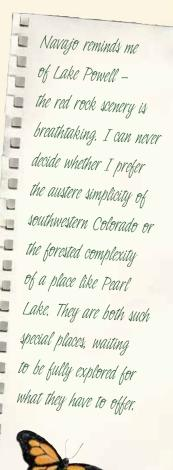
Located in the shadow of Pikes Peak, Mueller offers year round recreation in a forest and meadow setting. Modern campgrounds, Visitor Center, picnic areas and 50 miles of trail invite visitors to explore over 5,000 acres of backcountry. Watchable wildlife and scenic landscapes abound in this photographers' paradise.





Often compared to Lake Powell for its stunning scenery, Navajo's lake covers over 15.000 acres when full and extends more than 35 miles. Pack your fishing gear, but be sure to bring the camera, too. The sunsets are not to be missed.













NORTH STERLING

Nestled in the eastern grasslands, North Sterling provides a welcome resting spot for migrating waterfowl. Boating of all kinds, fishing, and wildlife watching are among the favorite activities on this large lake.

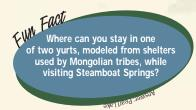
PAONIA

Paonia's streamside campsites and picnic tables provide ringside seats for a symphony of birdsong throughout the day.



PEARL LAKE

True to its name. Pearl Lake is a gem of a park, quiet and restful. It's the perfect place to watch sandhill cranes from your canoe, with a pristine setting that inspires photographic and artistic excellence, so be sure to bring your camera or watercolors.





A # A 🔊 🙃

North Sterling 24005 County Road 330 Sterling, CO 80751 north.sterling.park@state.co.us

(970) 522-3657




Paonia c/o Crawford PO Box 147. Crawford. CO 81415 crawford.park@state.co.us (970) 921-5721




Pearl Lake c/o Steamboat Lake PO Box 750. Clark. CO 80428 steamboat.lake@state.co.us (970) 879-3922

RIDGWAY

One of Colorado's favorite destination spots, Ridgway has it all - spectacular scenery, convenient campsites and visitor services, interpretive programs and exhibits, water sports, wildlife watching and more.





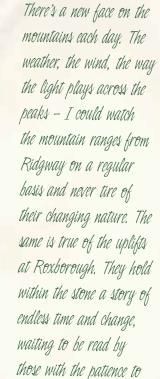


Ridgway 28555 Highway 550 Ridgway, CO 81432 ridgway.park@state.co.us (970) 626-5822



RIFLE FALLS

Rifle Falls has a surprise in store for those who thought it was just another campground. Here's the chance to explore an 80-foot year-round waterfall, streamside groves of trees filled with songbirds and limestone cliffs honeycombed with caves.





understand their significance.



Rifle Falls c/o Rifle Gap State Park 5775 Highway 325, Rifle, CO 81650 rifle.gap.park@state.co.us (970) 625-1607

-

-

-

Saw my first moose ever today. What a character it was with legs that didn't seem to fit its bulky body and enormous head! The visitor center at State Forest provided excellent information about these fascinating creatures. I'll make it a habit to stop in at the visitor center in every park that has one - it's a great way to get an insider's view of the unique features of the park.



RIFLE GAP

If you've longed to be able to tell a good fish story, Rifle Gap is the place for you. Known for excellent fishing, this park also offers good wildlife watching opportunities that vary throughout the year as waterfowl, elk and other migratory animals pass by.



Roxborough

There's no better place to investigate the geology of the Front Range than Roxborough State Park. This is where Colorado's seamy underside gets exposed. To get all the dirt, join an interpretive hike or explore the exhibits at the visitor center.



This state park features cascading waterfalls, hidden caves and limestone rock formations.



Rifle Gap 5775 Highway 325 Rifle. CO 81650 rifle.gap.park@state.co.us (970) 625-1607



Roxborough 4751 Roxborough Drive Littleton, CO 80125 roxborough.park@state.co.us (303) 973-3959

St. VRAIN

St. Vrain

3545 State Highway 119

st.vrain.park@state.co.us

Firestone, CO 80504

(303) 678-9402

With much to offer, St. Vrain is an ideal destination for those who want a break in the great outdoors. This is a great place for fishermen, campers, photographers, birders and anyone who loves to enjoy nature.

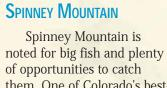




SAN LUIS

Just a short distance from Great Sand Dunes National Monument, San Luis offers the opportunity to explore a unique highdesert environment. Add an exceptional fishing lake and camping, and you have a park with something for everyone.





them. One of Colorado's bestkept secrets, Spinney stays relatively uncrowded on water and on land, offering day-use facilities only.





San Luis P O Box 150 Mosca, CO 81146 sanluis.park@state.co.us (719) 378-2020



Spinney Mountain c/o Eleven Mile 4229 County Road 92, Lake George, CO 80827 eleven.mile.park@state.co.us (719) 748-3401



STAGECOACH


Fish for northern pike and trophy trout by boat in warm weather, or try your hand at ice fishing when the snow falls. For those who enjoy year-round camping and outdoor adventure, Stagecoach is the place to be.

Great Sand Dunes National Park, Zapata Falls Recreation Area and the Alligator Farm are all within 15 miles of this park

STATE FOREST

State Forest may be the best place to see moose in Colorado. If you miss seeing a live moose, exhibits in the visitor center are the next best thing. Cabins and yurts add to the options for overnight accommodations in this scenic mountain setting.






STEAMBOAT LAKE

Steamboat Lake is a Colorado postcard come to life. Mountain peaks reflected in the clear lake are a photographer's dream. Summer or winter, Steamboat Lake offers spectacular views that provide the backdrop for a host of recreation opportunities on water and land.



SWEITZER LAKE

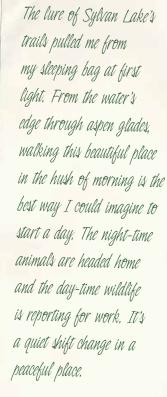
If you're looking for a place to picnic, swim or spend a little time on the water, Sweitzer Lake's dayuse facilities give residents in the area and travelers a chance to cool off during the summer.



SYLVAN LAKE

Tucked away among aspen glades and highmountain timber, Sylvan Lake's inspiring vistas and setting provide a relaxing mountain retreat. Cabins, yurts and campsites allow you to take full advantage of your time at this secluded forest lake.









Stagecoach PO Box 98 Oak Creek, CO 80467 stagecoach.park@state.co.us (970) 736-2436



State Forest 56750 Highway 14 Walden, CO 80480 state.forest@state.co.us (970) 723-8366



Steamboat Lake PO Box 750 Clark, CO 80428 steamboat.lake@state.co.us (970) 879-3922



Sweitzer Lake 1735 E Road, PO Box 173 Delta, CO 81416 sweitzer.park@state.co.us (970) 874-4258




Sylvan Lake PO Box 1475 Eagle, CO 81631 sylvan.lake.park@state.co.us (970) 328-2021

-

TRINIDAD LAKE

Step into the past at Trinidad Lake as you hike the historic Santa Fe Trail or marvel at the Victorian architecture of nearby Trinidad. With its semi-desert climate and plenty of sunshine, the park is a popular spot to enjoy year-round hiking, fishing and camping as well as seasonal boating.





VEGA

Vega offers year-round wildlife watching in the high mountains, surrounded by montane shrublands on the north side of Grand Mesa. Summertime water sports and wintertime snow sports complete Vega's pictureperfect setting.

YAMPA RIVER

Yampa River State Park is really several parks, extending along the entire Yampa Valley. Eight sites offer river access. So pack up your raft, canoe or kayak and travel the Yampa River for an unforgettable day.







Trinidad Lake 32610 Highway 12

Trinidad, CO 81082 trinidad.lake@state.co.us





Yampa River PO Box 759 Hayden, CO 81639 yampa.river@state.co.us (970) 276-2061

	Accessibility	FISH	CAMP	TRAILS	PICNIC	HUNT	SWIM	RESTROOMS	SHOWERS	VISITOR CENTER
I	ARKANSAS HEADWATERS	*	*	*	*	+	◆B	*		*
ľ	BARR LAKE	+		+	+	+		+		+
ı	BONNY LAKE	+	*+		*+		◆B	*	*	*
ı	BOYD LAKE	*	*	*	*	+	◆B	*	+	*
ı	CASTLEWOOD CANYON			*	*			*		*
ı	CHATFIELD	*	*	*	*		Α	*	*	
ľ	CHERRY CREEK	*	*	*	*		◆B	*	*	
Ì	CHEYENNE MOUNTAIN		*		+			*	*	*
ľ	CRAWFORD	*	*	*	*		* ◆ ^B	*	*	*
	ELDORADO CANYON	+		*	*			*		*
	ELEVEN MILE	+	*		*			*	*	*
	ELKHEAD RESERVOIR	+	+	+	*	*	В	*		
	GOLDEN GATE CANYON	*	*	*	*			**	*	*
	HARVEY GAP				*+		В	*+		
	HIGHLINE LAKE	+	*	+	*		♦B	*	*	
	JACKSON LAKE	*	**		+	+	◆B	*+	*+	*
	JMR - COLO. RIVER (Connected Lakes)	*		*	*			*		
	JMR - COLO. RIVER (Corn Lake)	*		*	*		_	*		
	JMR - COLO. RIVER (Island Acres)	+	*	+	+		♦B	*	*	
	JMR - COLO. RIVER (Fruita)	+	*	+	*		◆B	*	*	*
	JMR - COLO. RIVER (Wildlife Area)	+		*				*		
ı	JOHN MARTIN RESERVOIR	*	*		*		. ^	*	*	*
ı	LAKE PUEBLO	*	*	*	+	+	◆ ^A	*	*	*
	LATHROP	*	*	*	*		Ь	*	*	*
ŀ	MANCOS	+	* ⁵	*	*			*		**
ŀ	MUFILER	•	*	*	*			*	*	*
ŀ	NAVAJO	*	*		*			*	*	*
ŀ	NORTH STERLING	+	*		+	+	В	*	*	+
ł	PAONIA		*		*	•		*	*	•
ł	PFARI LAKE	+	* ◆3		+			*+		
ł	RIDGWAY	*	*5	*	*	+	◆B	*	*	*
ı	RIFLE FALLS	+	*+		*+			*+		
ľ	RIFLE GAP	+	+		+	+	◆B	*		*
ı	ROXBOROUGH			* ²				*		*
ı	ST. VRAIN	*	*	*	+			*		
-	SAN LUIS	*	*		*+			*+	*	
1	SPINNEY MOUNTAIN	+			*			*		
	STAGECOACH	+	*	*	+		◆B	*	*	
	STATE FOREST	+	*	+	+	+		*		*
	STEAMBOAT LAKE	+	* ◆³		+		◆B	*+	*	*
	SWEITZER LAKE	+ ¹		*	*+		◆B	*+	*	*
	SYLVAN LAKE	+	*4	+	*			*+	*	*
	TRINIDAD LAKE	+	*	*	*	+		*	*	*
	VEGA	*	*4		*			*	*	*
	YAMPA	+	*	+	*			*	*	*



With the number of universally accessible features in Colorado State Parks, there's virtually no reason for anyone to stay at home. I've seen wheelchair users, people with canes, and parents with strollers who are all getting around just fine and enjoying the experiences that the parks have to offer.

- ◆ some facilities accessible with assistance
- * some universally-accessible features are available
- A Lifeguards during peak periods. B No Lifeguards.
- 1 Fish are not edible.
- 2 Six passenger golf cart type vehicle available by reservation for persons with difficulty walking.
- 3 Cabins available with assistance.
- 4 Fully accessible cabin(s) available.
- 5 Fully accessible yurt(s) available.

FACILITIES CHART

			°*		٠,٠		CANYON		CEK	MOUNTAIN		CANYON	٤.	ESERVOIR
	PARK FACILITIES	ARKANS	ASWATERS* BARR L	BONNY	LAKE BOYD	AKE	CHATFIEL	CHERRY	CHEVEN	NE MOUNTAIN CRAWFOR	ELDORAD	O CANYON ELEVEN MI	E ELWHEAD	RESERVO
S	VISITOR/NATURE CENTER													
8	PICNIC SITES	117	60	98	90	55	139	106	41	40	35	20	20	12
EE.	GROUP PICNIC AREA													
S	STABLES/HORSE RENTAL													
	CAMPSITES	101		190	148		197	125	61	66		349	16	15
	ELECTRICAL HOOKUPS			100	148		197	98	51			51		59
(n	GROUP CAMPGROUND													
CAMPING	CABIN/TIPI/YURT													7
Z	DUMP STATION								51					
ũ	SHOWERS (Coin-operated)													
	LAUNDRY													
	VOLUNTEER CAMPHOSTING													
S	HIKING TRAILS - MILES	17	12	0.3	4	14.5	26	30	20	1.8	12	5	10	36
TRAIL	BICYCLING TRAILS - MILES	5	12		4		26	27	20	1.8	5	5	10	22
Ĕ	HORSEBACK TRAILS - MILES	8	12				24	27			12		10	22
	BOATING													
	BOAT RAMPS	21	1	6	2		3	2		2		3	2	
	BOAT RENTAL													
	FISHING													
RECREATION	FISH CLEANING STATION													
E	JET SKIING													
ECR	JET SKI RENTAL													
	MARINA													
WATER	MOORING/DOCKING													
≥	SAILBOARDING													
	SAILBOARDING RENTAL													
	SWIMMING			В	В		А	В		В			В	
	WATER-SKIING													
z	X-COUNTRY SKI/SNOWSHOEING													
WINTER RECREATION	ICE FISHING													
CRE	ICE SKATING													
~ RE	SNOWMOBILING													
	SNOWTUBING													
\$	WINTER CAMPING													
8	GEOCACHING													
OTHER RECREATION	HUNTING													
R REC	OHV													
Ë	ROCK CLIMBING													
	ELEVATION (FEET)	4-9400	5100	3700	5000	6300	5430	5550	6050	6600	6000	8597	6365	910
	TOTAL LAND ACRES	6190	1814	4793	334	2621	3895	3346	1680	334	1392	4257	1400	118
	WATER ACRES	150 mi	1950	1900	1747		1423	880		400	1 mi	3405	900	7
	MILES FROM DENVER	110	25	160	50	30	15	13	70	246	30	119	260	30

				. 6	RADO RIVER	RADO RIVER	RADO RIVER	RADO RIVER	RADO RIVER				
HARVEY	GAP HIGHLINE	LAKE JACKSO	N LAKE	A. ROBB COL Mected Lakes	M. ROBB COL	ROBB COLO	RADO RIVER ROBB COLOR ROBB COLOR JAMES	RADO RIVER A. ROBB - COLC A. ROBB - COLC A. ROBB - COLC JOHN MAR	TIN RVOIR LAKE PL	EBLO LATHROP	LORY	MANCOS	
30	105	60	24	20	11	50		17	348	40	20	12	Facility Available
													Facility is
	31	240			57	80		213	401	114	6	22	Facility is Not Offered
	31	260 163			44	74		109	401	114	0	32	A. Lifeguards during peak periods B. No Lifeguards.
												2	
	7.4	1.5	5	2	.8	1	1	4.5	38.6	5	20.2	5	
	7.4		5	1 2	.8		1	4.5	38.6 7.3	3	14.5 14.5	5 5	
	J				.4				7.5		14.5	J	
1	2	1	1	1	1			2	2	3		1	
									2				
В	В	В			В	В			А	В			
6400 33	4700 390	4440 892	4600	4600 100	4600 20	4700 120	4498 75	3851 1727	4880 8713	6400 1184	7015 2492	7800 336	* AUDA in portnovohio vilili fodor
287	173	2500	30	22	15	10	23	11449	5399	412	2472	217	 AHRA, in partnership with federa agencies, actively participates in
200	264	80	260	256	240	230	256	215	101	165	82	362	management of approximately 12,000 acres.

For detailed information, please visit the individual park page on our Web site at www.parks.state.co.us

24 www.parks.state.co.us 1-800-678-CAMP or 303-470-1144 www.parks.state.co.us 1-800-678-CAMP or 303-470-1144 25

FACILITIES CHART (CONT.)

	PARK FACILITIES	MUELLER	NAVAJO*	NORTH ST	PAONIA	PEARL LA	KE RIDGWA	RIFLE FAL	LS RIFLE GAP	ROXBOR	JUGH ST. VRA	in san lu	SPINNE	MOUNTAIN
	VISITOR/NATURE CENTER													
CES	PICNIC SITES	41	12	38	11	7	87	12	14		7	27	20	50
S	GROUP PICNIC AREA													
SE	STABLES/HORSE RENTAL													
	CAMPSITES	132	146	141	11	36	280	20	89		80	51		96
	ELECTRICAL HOOKUPS	110		97				13						65
	GROUP CAMPGROUND													
N	CABIN/TIPI/YURT	3	3			2	3							
CAMPING	DUMP STATION													
C	SHOWERS (Coin-operated)													
	LAUNDRY													
	VOLUNTEER CAMPHOSTING													
S	HIKING TRAILS - MILES	50	5	6		.6	14	2		18	2	4		8
TRAIL	BICYCLING TRAILS - MILES	19	5	5.5		.6	14					4		8
H	HORSEBACK TRAILS - MILES	27		3.5										
	BOATING													
	BOAT RAMPS		1	3	1	1	1		1			1	2	2
	BOAT RENTAL													
	FISHING													
0	FISH CLEANING STATION						2							
RECREATION	JET SKIING													
EC.	JET SKI RENTAL													
	MARINA													
WATER	MOORING/DOCKING													
>	SAILBOARDING													
	SAILBOARDING RENTAL													
	SWIMMING		В	В			В		В					В
	WATER-SKIING													
2	X-COUNTRY SKI/SNOWSHOEING													
RECREATION	ICE FISHING													
CRE	ICE SKATING													
Z RE	SNOWMOBILING													
WINTER	SNOWTUBING													
M	WINTER CAMPING													
N	GEOCACHING													
REATI	HUNTING													
OTHER RECREATION	OHV													
E O	ROCK CLIMBING													
	ELEVATION (FEET)	9500	6100	4065	6500	8065	6870	6800	6000	6500	4900	7525	8686	7250
	TOTAL LAND ACRES	5112	2087	2820	1523	134	2207	48	981	3316	452	136	3636	870
	WATER ACRES	5	3000	2880	334	166	994		360	1	236	450	2444	771
	MILES FROM DENVER	100	310	137	214	180	280	210	200	15	30	245	115	150

	rest Steamboa	LAKE	AKE	uE ,	ake		en.
STATE FOR	STEAMBOR	T LANE SWETZER	LAKE SYLVAN LA	KE TRINIDAD	VEGA	VAMPA (H	adquarters) YAMPA (Riv
9	25	32	30	40	27		27
040	400		- 44	70	110	F0	00
219 32	188 83		44	72	110 33	50	20
32	03				33	35	
15	10		12		5	2	
10	10		12		Ü		
94	5.5	1.5	1.5	10		1.25	varies
130	4.4	1.5		10			
130	6	1.5		4			
	_				_		
2	3	1	1	1	3		8
	В	В				В	В
9100	8100	5000	8500	6300	8000	6300	varies
70668	1809	73	1506	2060	925	70	134 mi
170	1011	137	42	800	900		
143	180	285	150	200	256	235	varies

 Lifeguards during peak periods.
 No Lifeguards. What a great day! And
the best part is, I can
have a relaxing night at
my campsite listening to
the sounds of night and - roasting marshmallows around the campfire.

Tomorrow I have a full day of boating, fishing and swimming.


Can't wait! TANAGER

Facility Available

For detailed information, please visit the individual park page on our Web site at www.parks.state.co.us

26 www.parks.state.co.us 1-800-678-CAMP or 303-470-1144 27

^{* -} of over 15,000 surface acres of water, approximately 3000 are located in Colorado; the rest are in New Mexico. Boaters may launch in either state and use the entire reservoir, valid NM and CO fishing licenses are required.



Notes RAINBOW TROUT 30 www.parks.state.co.us 1-800-678-CAMP or 303-470-1144 www.parks.state.co.us 1-800-678-CAMP or 303-470-1144 **31**